NOTICE!!

These documents have been scanned!

Do not place un-scanned documents beneath this notice!

Do not remove this notice from this file!

GPO Jacket No. 560-102
Print Order 61540
Rise Business Services, LLC
Job=AZ15 6/6/2019



Box Number= AZ15122

Claim Begin-End: AMC357879-AMC357880

1 Initial Receipt



United States Department of the Interior Bureau of Land Management

BUSINESS & SUPPORT SVCS DIV 222 N CENTRAL AVE PHOENIX, AZ 85004 -2203 Phone: (602) 417-9200

	Receipt	
No:	676087	

Transaction #: 704219

Date of Transaction: 05/08/2003

CUSTOMER: GREG LACEY

PO BOX 1533

QUARTZSITE, AZ 85346

RK 6/11/2003 ENTERED IN COMPUTER

LINE #	QTY	DESCRIPTION	REMARKS	UNIT PRICE	TOTAL
1	2.00	LOCATABLE MINERALS / MINING CLAIMS-NEW, UNADJUDI, ONE OR MORE AUTH NO'S / NEW MINING CLAIM SVC CHG \$10 (1930) CASES: AMC357879/\$10.00, AMC357880/\$10.00		- n/a -	20.00
2	2.00	LOCATABLE MINERALS / MINING CLAIMS-NEW, UNADJUDI, ONE OR MORE AUTH NO'S / NEW MINING CLAIM LOCATION FEE \$25(1993) CASES: AMC357879/\$25.00, AMC357880/\$25.00		- n/a -	50.00
3	2.00	LOCATABLE MINERALS / MINING CLAIMS-NEW, UNADJUDI, ONE OR MORE AUTH NO'S / NEW MINING CLM MAINT FEE \$100(1993) CASES: AMC357879/\$100.00, AMC357880/\$100.00		- n/a -	200.00

		PAYMENT INFORMATION		
1	AMOUNT:	\$270.00	POSTMARKED:	05/06/2003
	TYPE:	CHECK	RECEIVED:	05/07/2003
	CHECK NO:	7859080553		
	NAME:	LACEY, GREG PO BOX 1533 QUARTZSITE AZ 85346		

REMARKS

This receipt was generated by the automated BLM Collections and Billing System and is a paper representation of a portion of the official electronic record contained therein.

NOTICE!!

These documents have been scanned!

Do not place un-scanned documents beneath this notice!

Do not remove this notice from this file!

GPO Jacket No. 560-102
Print Order 61540
Rise Business Services, LLC
Job=AZ15 6/6/2019



Box Number= AZ15122



Claim Begin-End: AMC357879-AMC357880

2 Correspondence



NO DOCUMENTS FOUND

NO DOCUMENTS FOUND NO DOCUMENTS FOUND

NOTICE!!

These documents have been scanned!

Do not place un-scanned documents beneath this notice!

Do not remove this notice from this file!

GPO Jacket No. 560-102
Print Order 61540
Rise Business Services, LLC
Job=AZ15 6/6/2019



Box Number= AZ15122



Claim Begin-End: AMC357879-AMC357880

3 Transfers



NO DOCUMENTS FOUND

NO DOCUMENTS FOUND NO DOCUMENTS FOUND

NOTICE!!

These documents have been scanned!

Do not place un-scanned documents beneath this notice!

Do not remove this notice from this file!

GPO Jacket No. 560-102 Print Order 61540 Rise Business Services, LLC Job=AZ15 6/6/2019



Box Number= AZ15122



Claim Begin-End: AMC357879-AMC357880

4 Annual Filings



Form 3830-2 (January 2017)

UNITED STATES DEPARTMENT OF THE INTERIOR **BUREAU OF LAND MANAGEMENT**

MAINTENANCE FEE WAIVER CERTIFICATION

SEE INSTRUCTIONS ON PAGE 2

FORM APPROVED OMB NO. 1004-0114

Expires: January 31, 2020

			20 2	,
١.	This small miner waiver is filed for the assessment year beginning on September 1, 244	18	and ending on September 1. 4.4+4	RAM

- 2. The undersigned and all related parties owned ten or fewer mining claims, mill, or tunnel sites located and maintained on Federal lands in the United States of America on September 1, 2019
- 3. The undersigned have performed the assessment work required by law for each mining claim listed prior to filing this waiver and understand that by filing this form, the undersigned must file an affidavit of assessment work with the Bureau of Land Management (BLM) by the December 30th following the filing of this waiver.
- 4. The undersigned understand that if the assessment work obligation has not yet come due under 30 U.S.C. 28 (for those claims in their first assessment year only), a notice of intent to hold reciting this condition must be recorded by the December 30th following the filing of this waiver.
- The undersigned understand that mill and tunnel sites may also be listed on this waiver and be waived from payment of the maintenance fee, and that a notice of intent to hold for these sites is required to be filed with the BLM by the December 30th following the filing of this waiver.
- The undersigned understand and acknowledge that pursuant to 43 U.S.C. 1212 and 18 U.S.C. 1001, the filing or recording of a false, fictitious, or fraudulent document with the BLM may result in a fine of up to \$250,000, a prison term not to exceed five years, or both.
- 7. The mining claims, mill or tunnel sites for which this waiver from payment of the maintenance fees is requested are:

CLAIM OR SITE NAME	BLM RECORDATION SERIAL NUMBER
1. John WAYNE	1 AMC 351880
2. RAIN MAKER	AMC 357879
3.	
4.	
5.	
6.	20 B
7.	
8.	N TOPE
9.	•
10.	D THE
Greg LACLY (Owner's Name - Please Print) FO Box 446 (Owner's Mailing Address)	Owner's Signature) City) Owner's Signature) A2 8533 (City) (State) (Zip Code)
(Owner's Name - Please Print)	(Owner's Signature)
(Owner's Mailing Address)	(City) (State) (Zip Code)
(Owner's Name - Please Print)	(Owner's Signature)
(Owner's Mailing Address)	(City) (State) (Zip Code)
(Owner's Name - Please Print)	(Owner's Signature)
(Owner's Mailing Address)	(City) (State) (Zip Code)
Continued on page 2) ###################################	819 BY: UM

(Owner's Name - Please Print)	(Own	(Owner's Signature)			
(Owner's Mailing Address)	(City)	(State)	(Zip Code)		
(Owner's Name - Please Print)	(Own	ner's Signature)			
(Owner's Mailing Address)	(City)	(State)	(Zip Code)		
(Owner's Name - Please Print)	(Own	ner's Signature)			
(Owner's Mailing Address)	(City)	(State)	(Zip Code)		
(Owner's Name - Please Print)	(Own	ner's Signature)			
(Owner's Mailing Address)	(City)	(State)	(Zip Code)		

18 U.S.C. 1001 and 43 U.S.C. 1212 make it a crime for any person knowingly and willfully to make to any department or agency of the United States any false, fictitious or fraudulent statements or representations as to any matter within its jurisdiction.

INSTRUCTIONS

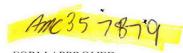
- 1. This certification is made under the provisions of 43 U.S.C. § 1744 and 30 U.S.C. §28-28k and the regulations thereunder (43 CFR Part 3830).
- 2. The claimant(s) must fill in the dates in paragraph 1 for the beginning and ending of the assessment year for which this waiver is sought.
- 3. The claimant(s) must fill in the date in paragraph 2 for the beginning of the assessment year for which this waiver is sought.
- 4. All claim and site names and BLM serial numbers must be listed for the mining claims, mill sites, and tunnel sites for which the waiver is sought.
- 5. All owners of the mining claims, mill sites, and tunnel sites and their addresses must be given.
- 6. This waiver form must be signed by all the claimants or their designated agent, in original form. If an agent is designated, a notarized designation of agent, signed by all of the claimants with proper address given, must be submitted with this waiver.
- 7. This form must be filed no later than September 1st for the upcoming assessment year in the BLM State Office where the mining claims or sites are recorded, or the waiver cannot be granted by the BLM. (Example: To obtain a waiver for the assessment year 2012, which begins on September 1, 2011, you must qualify for and file for a waiver no later than September 1, 2011, in the proper BLM State Office.)
- 8. For all mining claims which require assessment work, you must record an affidavit of labor on or before the December 30th immediately following the filing of this waiver. For all other mining claims or sites waived, you must record a notice of intent to hold on or before the December 30th immediately following the filing of this waiver.
- 9. Mill and tunnel sites may also be listed on this waiver and be waived from payment of the maintenance fee. A notice of intent to hold for these sites is required to be filed by the December 30th following the filing of this waiver.

FOR OFFICIAL USE ONLY

• Form 3830-2 (January 2017)

T OF THE INTERIOR BUREAU OF LAND MANAGEMENT





FORM APPROVED OMB NO. 1004-0114 Expires: January 31, 2020

SEE INSTRUCTIONS ON PAGE 2

- This small miner waiver is filed for the assessment year beginning on September 1, 2018 and ending on September 1,
- The undersigned and all related parties owned ten or fewer mining claims, mill, or tunnel sites located and maintained on Federal lands in the United States of America on September 1, 2018
- 3. The undersigned have performed the assessment work required by law for each mining claim listed prior to filing this waiver and understand that by filing this form, the undersigned must file an affidavit of assessment work with the Bureau of Land Management (BLM) by the December 30th following the filing of this waiver.
- The undersigned understand that if the assessment work obligation has not yet come due under 30 U.S.C. 28 (for those claims in their first assessment year only), a notice of intent to hold reciting this condition must be recorded by the December 30th following the filing of this waiver.
- The undersigned understand that mill and tunnel sites may also be listed on this waiver and be waived from payment of the maintenance fee, and that a notice of intent to hold for these sites is required to be filed with the BLM by the December 30th following the filing of this waiver.
- The undersigned understand and acknowledge that pursuant to 43 U.S.C. 1212 and 18 U.S.C. 1001, the filing or recording of a false, fictitious, or fraudulent document with the BLM may result in a fine of up to \$250,000, a prison term not to exceed five years, or both.
- 7. The mining claims, mill or tunnel sites for which this waiver from payment of the maintenance fees is requested are:

CLAIM OR SITE NAME	BLM RECO	RDATION SERIA	L NUMBER
1. John WAYNE	/	57880	
2. RAIN MAKER	DANO T	357879	7
3.	17/11/2		
4.		P = E	
5.		5 3	
6.		HOENIX.	20
7.		X 30	CH CH
8.		AR A	CEIVE
9.		N	0
10.		O N T	
The owner(s) (claimants) of the above mining claims and sites are:	1	- M	
A D C D L		_	
They facey	XXXX X		
(Owner's Name - Please Print)	(Owner's	s Signature)	07-
10 pax 446	2 HRAD Werg	- AZ	155,
(Owner's Mailing Address)	(City)	(State)	(Zip Code)
(Owner's Name - Please Print)	(Owner's	s Signature)	
(Smel smalle Trease limi)	(Owner s	s digitature)	
(Owner's Mailing Address)	(City)	(State)	(Zip Code)
			7/
(Owner's Name - Please Print)	(Owner's	s Signature)	
(Owner's Mailing Address)	(City)	(State)	(7in Code)
(Omici 3 Hailing Address)	(City)	(State)	(Zip Code)
(Owner's Name - Please Print)	(Owner's	s Signature)	
3	EDER		
(Owner's Mailing Address) (Continued on page 2)	(City)	(State)	(Zip Code)
SEP	0 4 2013		
	0		N

(Owner's Name - Please Print)	(Owner's Signature)		
(Owner's Mailing Address)	(City)	(State)	(Zip Code)
(Owner's Name - Please Print)	(Own	er's Signature)	
(Owner's Mailing Address)	(City)	(State)	(Zip Code)
(Owner's Name - Please Print)	(Own	er's Signature)	
(Owner's Mailing Address)	(City)	(State)	(Zip Code)
(Owner's Name - Please Print)	(Own	er's Signature)	
(Owner's Mailing Address)	(City)	(State)	(Zip Code

18 U.S.C. 1001 and 43 U.S.C. 1212 make it a crime for any person knowingly and willfully to make to any department or agency of the United States any false, fictitious or fraudulent statements or representations as to any matter within its jurisdiction.

-

INSTRUCTIONS

- 1. This certification is made under the provisions of 43 U.S.C. § 1744 and 30 U.S.C. §28-28k and the regulations thereunder (43 CFR Part 3830).
- 2. The claimant(s) must fill in the dates in paragraph 1 for the beginning and ending of the assessment year for which this waiver is sought.
- 3. The claimant(s) must fill in the date in paragraph 2 for the beginning of the assessment year for which this waiver is sought.
- 4. All claim and site names and BLM serial numbers must be listed for the mining claims, mill sites, and tunnel sites for which the waiver is sought.
- 5. All owners of the mining claims, mill sites, and tunnel sites and their addresses must be given.
- 6. This waiver form must be signed by all the claimants or their designated agent, in original form. If an agent is designated, a notarized designation of agent, signed by all of the claimants with proper address given, must be submitted with this waiver.
- 7. This form must be filed no later than September 1st for the upcoming assessment year in the BLM State Office where the mining claims or sites are recorded, or the waiver cannot be granted by the BLM. (Example: To obtain a waiver for the assessment year 2012, which begins on September 1, 2011, you must qualify for and file for a waiver no later than September 1, 2011, in the proper BLM State Office.)
- 8. For all mining claims which require assessment work, you must record an affidavit of labor on or before the December 30th immediately following the filing of this waiver. For all other mining claims or sites waived, you must record a notice of intent to hold on or before the December 30th immediately following the filing of this waiver.
- 9. Mill and tunnel sites may also be listed on this waiver and be waived from payment of the maintenance fee. A notice of intent to hold for these sites is required to be filed by the December 30th following the filing of this waiver.

FOR OFFICIAL USE ONLY

(Continued on page 3)

GREG LACEY +
PODOX 446
Chrenberg AZ 85334 PHOENIX AZ 852 25 JUL 2018 PM 3 I BLM ARIZ STATE Office BLM ARIZ DIATE OFFICE BLM ARES PHOENIX AZ

CLAIMS DPT

85004-442700

in .

Form 3830-2 (October 2013)

U D STATES DEPARTM OF THE INTERIOR BUREAU OF LAND MANAGEMENT



ER

Ame 357879

FORM APPROVED OMB NO. 1004-0114 Expires: October 31, 2016

MAINTENANCE FEE WAIVER CERTIFICATION

SEE INSTRUCTIONS ON PAGE 2

This small miner waiver is filed for the assessment year beginning on September 1, with and ending on September 1, 2018.	
The undersigned and all related parties owned ten or fewer mining claims, mill, or tunnel sites located and maintained on Federal lands in the Unit	tod

The undersigned and all related parties owned ten or fewer mining claims, mill, or tunnel sites located and maintained on Federal lands in the United States
of America on September 1, 20 7.

3. The undersigned have performed the assessment work required by law for each mining claim listed prior to filing this waiver and understand that by filing this form, the undersigned must file an affidavit of assessment work with the Bureau of Land Management (BLM) by the December 30th following the filing of this waiver.

4. The undersigned understand that if the assessment work obligation has not yet come due under 30 U.S.C. 28 (for those claims in their first assessment year only), a notice of intent to hold reciting this condition must be recorded by the December 30th following the filing of this waiver.

5. The undersigned understand that mill and tunnel sites may also be listed on this waiver and be waived from payment of the maintenance fee, and that a notice of intent to hold for these sites is required to be filed with the BLM by the December 30th following the filing of this waiver.

6. The undersigned understand and acknowledge that pursuant to 43 U.S.C. 1212 and 18 U.S.C. 1001, the filing or recording of a false, fictitious, or fraudulent document with the BLM may result in a fine of up to \$250,000, a prison term not to exceed five years, or both.

7. The mining claims, mill or tunnel sites for which this waiver from payment of the maintenance fees is requested are:

3.	AMC	CORDATION SER	
2. BAIN MAKER 3.	AMC	-	
		3578	79
4.			
5.			
6.		무월	22
7.			- 3 >
8.	4-1	2 =	SE CO
9.	***************************************	× -0	<u> </u>
10.		PHOENIX. ARIZONA	mm
The owner(s) (claimants) of the above mining claims and sites are:		<u>0</u> N	70
The emercial (community) of the above mining elains and sites are.		D -	FICE
GREG LACEY	\$	w	
(Owner's Name - Please Print)	(Own	er's Signature)	
8.0 DOX 446 chrent	erg	AZ	85334
(Owner's Mailing Address) (C	City	(State)	(Zip Code)
(Owner's Name - Please Print)	(Own	er's Signature)	
(Owner's Mailing Address) (C	Sity)	(State)	(Zip Code)
(Owner's Name - Please Print)	(Own	er's Signature)	
(Owner's Mailing Address) (C	ity)	(State)	(Zip Code)
(Owner's Name - Please Print)	(Own	er's Signature)	
(Continued on page 2) (Continued on page 2)	ity)	(State)	(Zip Code)

(Owner's Name - Please Print)		(Owi	ner's Signature)	
	· ·		· 	
(Owner's Mailing Address)		(City)	(State)	(Zip Code
(Owner's Name - Please Print)		(Own	ner's Signature)	
(Owner's Mailing Address)		(City)	(State)	(Zip Code
	· · · · · · · · · · · · · · · · · · ·			
(Owner's Name - Please Print)		(Own	ner's Signature)	
(Owner's Mailing Address)		(City)	(State)	(Zip Code
	,		and and the tell and and and tell and t	
(Owner's Name - Please Print)		(Own	ner's Signature)	
		(City)	(State)	(Zip Code

INSTRUCTIONS

- 1. This certification is made under the provisions of 43 U.S.C. § 1744 and 30 U.S.C. §28-28k and the regulations thereunder (43 CFR Part 3830).
- 2. The claimant(s) must fill in the dates in paragraph 1 for the beginning and ending of the assessment year for which this waiver is sought.
- 3. The claimant(s) must fill in the date in paragraph 2 for the beginning of the assessment year for which this waiver is sought.
- 4. All claim and site names and BLM serial numbers must be listed for the mining claims, mill sites, and tunnel sites for which the waiver is sought.
- 5. All owners of the mining claims, mill sites, and tunnel sites and their addresses must be given.
- 6. This waiver form must be signed by all the claimants or their designated agent, in original form. If an agent is designated, a notarized designation of agent, signed by all of the claimants with proper address given, must be submitted with this waiver.
- 7. This form must be filed no later than September 1st for the upcoming assessment year in the BLM State Office where the mining claims or sites are recorded, or the waiver cannot be granted by the BLM. (Example: To obtain a waiver for the assessment year 2012, which begins on September 1, 2011, you must qualify for and file for a waiver no later than September 1, 2011, in the proper BLM State Office.)
- 8. For all mining claims which require assessment work, you must record an affidavit of labor on or before the December 30th immediately following the filing of this waiver. For all other mining claims or sites waived, you must record a notice of intent to hold on or before the December 30th immediately following the filing of this waiver.
- 9. Mill and tunnel sites may also be listed on this waiver and be waived from payment of the maintenance fee. A notice of intent to hold for these sites is required to be filed by the December 30th following the filing of this waiver.

FOR OFFICIAL USE ONLY

When Recorded Return Document to: STEGY LASSY ED CASY 445 EDICINISERY AT 85334	S-DIZ- OB Z D BAKEK, F L RECORDS DIS LI:03	ECORDET OF LA P	MAZ COUNTY econdins F	. (** ee \$15.00 3578
Check here is this is a change of address.				
Telephone:E-mail address:				
AFFIDAVIT OF DEDECTION AND DESCRIPTION OF THE PROPERTY OF THE				
AFFIDAVIT OF PERFORMANCE OF ANNUAL WORK			2018	<u>C</u>
1. State of Arizona, County of AA VAZ ss	: BLM		rn c	N 20
2.1 (Name) 1/25 LACEY	Date Stamp		UL 19 P 2: NIX. ARIZON	303 303 303
3. Reside at (Address) POBOX 446 cr 48797			ARI.	MA
Sourdough FS			N07	97
City CHRON DEPS County Cotts PAT	•		Δ Ξ	<u> </u>
State Zip 85334 being duly sworn, depose and say that I a eighteen years of age, and that all of the facts set forth in this affidavit, s U.S.C. 1001 pertaining to the filing of false, fictitious, or fraudulent stater correct according to the best of my knowledge, information and belief. 4. Owner's name and address (If not shown in Items 1-3 above).	ubject to the nents with the	nrovieio	one and non	altice of 19
5. That I am personally acquainted with the mining claim(s). The work are expense of the owner(s) of said claim(s). Said contiguous group of claim (s). A PROCESSION (optional) Mining District;	nd improvem s, listed on	this docu	re made by iment, are s	and at the situated in the
Line NUMBER CLAIM/SITE NAME COUNTY RECORD DATA (If available)		TWP	RNG	SEC
1 HATTE A XE JOHN WAYNE		HN	26	25
01 2 o y 17 35 48 79 BATTO MAKEL		4N	21 W	5/2 /4
3				01 -1
4				+
5				
6				
			Forms MC	<u></u>

Form: MCF108 Revised Jan. 2006



	BLM AZ STATE OFFICE Stamp
7	
8	
9	
10	
7. That the following persons were employed to perform	
9. Dated: 16-27-348 Signature: 200	
By:	Public, this
Bureau of Land Management Arizona State Office www.az.blm.gov	No. of Claims: $2 \times $10 = 20 Check No.: $25/238/49/6$ nit. Etc. Receipt No.: $42/608/$ For BLM Use Only

Form: MCF108 Revised Jan. 2006 Page 2 of 2

This form is available from the Arizona Department of Mines & Mineral Resources and may be reproduced.

FORCE TO BAKEN RECORDED 3578


OFFICIAL RECORDS OF LA PAZ COUNTY, AZ O7-09-2015 LIFOZ AN Recording Fee \$10.00

When Recorded Return Document to:	BLM Date Stamp	PHOENIX, ARIZONA	2018 JUL 19 P 2: 13	RECEIVED RECEIVED
E-mail Address I (We) intend to hold the claims(s) and/or site(s) listed below for the caler file a Notice of Intent to Hold in the county where the claim (s) is located. Reason for filing a Notice of Intent to Hold instead of an assessment work.	k filing (shock one			
Maintenance fee was paid to maintain claim(s) during this assessment will or tunnel sites. Claim(s) was located during the current assessment year. BLM has deferred assessment work (attach copy of decision grantin deferment including date petition was filed.)	ent year.		petition	for

Line No.	AMC NUMBER	CLAIM/SITE NAME	COUNTY RECORDER DATA (If available)	TWP	RNG	SEC
1	357880	John wayne	LA PAZ	4N	2,4	25
2	357879	BAINMAKER	in PAZ	41	21 W	5/N 44
3	,					or pa
4						
5						
6		1				
7						
8						
9						
10						

Form: MCF110 Revised Jan.2006 Page 1 of 2

NOTICE	OF	INTENTION	то	HOLD	MINING	CLAIMS/SI	TES
page 2							



) .
1. State of Arizona, County of	
2.1 (Name) GRES LACKY	Wilde
3. Reside at (Address) FO BOX	740
an about hore county LA PAS	State 14 Z Zip 3334 being duly sworn, depose and
say that I am a citizen of the United States, more	than eighteen years of age, that all of the facts set forth in this 18 U.S.C. 1001 pertaining to the filing of false, fictitious, or fraudulent correct according to the best of my knowledge, information and belief.
4. Owner's name and address (If not shown in Ite	ems 1-3 above)
10	O
5. Dated: 6.27.261 × Signature:	
	No. of Claims: x \$10 =
Bureau of Land Management	Check No: Init
Arizona State Office www.az.bim.gov	Receipt No.:
	For BLM Use Only

Form: MCF110 Revised Jan. 2006 Page 2 of 2

When Recorded Mail To:

Mail Address_10

Document Title

AR54-480

Mr. Greg Lacey PO Box 446 Ehrenberg, AZ 85334-0446

STATE office of BLM 17 JUL 2018 PM 3 L 1. N Central Ave Box 555 phoenix AZ



Claim ReNEWAL

85004-442700

PHOENIX AZ 852

85004

United States Department of the Interior Bureau of Land Management

Receipt

DIV OF LANDS, MINRLS & ENERGY ONE N CENTRAL AVE PHOENIX, AZ 85004 -4427 Phone: 602-417-9200

EHRENBERG, AZ 85334-0446 US

No:

4216081

Transaction #: 4331206
Date of Transaction: 07/20/2018

CUSTOMER:

GREG LACEY
PO BOX 446

LINE #	QTY	DESCRIPTION	REMARKS	UNIT PRICE	TOTAL
1	1.00	NO NEW- NADII ONE ALLIH NO ONI Y /	2018 POL &2019 WAIV (2) & NOI	- n/a -	20.00
TOTAL:					\$20.00

	PAYMENT INFORMATION							
1	AMOUNT:	20.00	POSTMARKED:	N/A				
	TYPE:	CHECK	RECEIVED:	07/19/2018				
	CHECK NO:	25123864972						
	NAME:	LACEY, GREG						
		PO BOX 446						
		EHRENBERG AZ 85334-0446 US						

REMARKS	

This receipt was generated by the automated BLM Collections and Billing System and is a paper representation of a portion of the official electronic record contained therein.

U D STATES DEPARTMENT OF THE INTERIOR BUREAU OF LAND MANAGEMENT



357879

FORM APPROVED OMB NO. 1004-0114 Expires: October 31, 2016

MAINTENANCE FEE WAIVER CERTIFICATION

SEE INSTRUCTIONS ON PAGE 2

1. This small miner waiver is filed for the assessment year beginning on September 1, 2018 and ending on September 1;

2. The undersigned and all related parties owned ten or fewer mining claims, mill, or tunnel sites located and maintained on Federal lands in the United States of America on September 1, 2017

3. The undersigned have performed the assessment work required by law for each mining claim listed prior to filing this waiver and understand that by filing this form, the undersigned must file an affidavit of assessment work with the Bureau of Land Management (BLM) by the December 30th following the filing of this waiver.

4. The undersigned understand that if the assessment work obligation has not yet come due under 30 U.S.C. 28 (for those claims in their first assessment year only), a notice of intent to hold reciting this condition must be recorded by the December 30th following the filing of this waiver.

5. The undersigned understand that mill and tunnel sites may also be listed on this waiver and be waived from payment of the maintenance fee, and that a notice of intent to hold for these sites is required to be filed with the BLM by the December 30th following the filing of this waiver.

6. The undersigned understand and acknowledge that pursuant to 43 U.S.C. 1212 and 18 U.S.C. 1001, the filing or recording of a false, fictitious, or fraudulent document with the BLM may result in a fine of up to \$250,000, a prison term not to exceed five years, or both.

7. The mining claims, mill or tunnel sites for which this waiver from payment of the maintenance fees is requested are:

CLAIM OR SITE NAME	BLM REC	BLM RECORDATION SERIAL NUMBER				
1. JOHN WAYNE	AMO	357 88	0			
1. JOHN WHYNE 2. KAIN MAKE	AMC	357 87	9			
3.			/			
4.						
5.						
6.		E				
7.						
8.			NA THE			
9.		- X -	IR			
10.		0	- S			
The owner(s) (claimants) of the above mining claims and sites are:	^	The N				
Course of A A A A A	A of	2				
Greg LACLY	100					
(Owner's Name - Please Print)	(Owne	r's Signature)	100-11			
		_AZ	95734			
(Owner's Mailing Address)	(City)	(State)	(Zip Code)			
(Owner's Name - Please Print)	(Owner	r's Signature)				
((Owne.	s Signature)				
(Owner's Mailing Address)	(City)	(State)	(Zip Code)			
	(=1,5)	(State)	(Zip Code)			
(Owner's Name - Please Print)	(Owner's Signature)					
(Owner's Mailing Address)	(City)	(State)	(Zip Code)			
TEREN						
0 12 2 2 20 20 20 20 20 20 20 20 20 20 20 2						
(Owner's Name - Please Print) 3 3 2 207	(Owner	's Signature)				
(Owner's Mailing Address)	(0)(-)					
Continued on page 2)	(City)	(State)	(Zip Code)			
onumada on page 2)						

When Recorded Return Document to: CTRES (RCE) P.O BOX Y46 EINRANGERS AZ 85334	Pase 1 of Requested SHELLY 0 BAK OFFICIAL REC	Grea La ER, RECORU)ER	3578 YTY, AZ Fee \$15.00
☐ Check here is this is a change of address. Telephone:				
E-mail address:				
AFFIDAVIT OF PERFORMANCE OF ANNUAL W	VORK			
1. State of Arizona, County of LA Pa 2				
2.1 (Name) TYES GACEY	SS: BL	e	Control Control	ì
3. Reside at (Address) PO Box 440	Star	mp		
48792 Sour Jough My			~]	100
City EH PPN bry County LA			E T	7
State AC Zip 85734 being duly sworn, de	epose and say that I am a citiz	en of the Liv		
U.S.C. 1001 pertaining to the filling of false, fictitiou correct according to the best of my knowledge, info	s, or fraudulent statements wi	the provision the United	ons and per d States, ar	nalties of 18 te true and
4. Owner's name and address (If not shown in Item	is 1-3 above)			
			- 10	,
5. That I am personally acquainted with the mining expense of the owner(s) of said claim(s). Said conti	and a group of ciairis, listed	on inis docu	re made by ment, are s	and at the ituated in the
Line NUMBER CLAIM/SITE NAME	COUNTY RECORDER DATA (If available)	TWP	RNG	SEC
Jame John WAINE		4N	2W	25
\$ 200 35 \$ 8.79 EAINMART		41	21W	5/10/26
3		1		77 25
4				
5			-	
6				

AUG 0 3 2017

				V			
			BLM Date Stamp		PHOENIX, ARIZ	2011 AUG - 1 P	63A13038. Z* W78
						7	<u></u>
						0	ļ.
	presi 1						
10				X - 1	1		
Tha	TRES LA	ovements performed were	: OVerbur	den	R	MOU	40
		, 0					
Da	ted: 6 - 22. 20/3	ignature:	3 6	+L day o			J'A!
JBS	SCRIBED AND SWO	ORN TO before me, a Nota	ary Public, this	day o	f	414	20_//
		$\alpha \sim \Delta$		ATHERE .			
	ry Public	Yesa K. Bu	inch		My Con	La Paz Co	Alizona
ota	ry Public	Yesa K. Bu 5-5-1	inch 9		My Con	La Paz Co	- Adzona unty
/ly C Bure Arizo	Miles O	Yusa K. Bu 5-5-1	No. of Claims: Check No.: M. Receipt No.: 39	2		La Paz Co	unty
lotai	commission Expires _	Yusa K. Bu 5-5-) ment	Check No.:	2 0. In 0.757	_x \$	La Paz Conm. Expires	- Adzona unty

LISA R. BUNCH
Notary Public Arizona
La Paz County
Ny Comm. Expires May 5, 2019

Form: MCF108 Revised July 2014 Page 2 of 2

My Comm. Expires May 5, 2019 This form is available from the Arizona Geological Survey and may be reproduced.

Page 1 of Page 1 of Requested by. Grea Lacy SHELLY D BAKER, RECORDER OFFICIAL RECORDS OF LA PAZ COUNTY, AZ 07-20-2017 09:11 AM Recording Fee \$10.00

NOTICE OF INTENTION TO HOLD MINING CLAIMS/SITES When Recorded Return Document to:	BLM Date Stamp		PHOENX	2011 AUG -	18 Z W M TB
Check here if this is a change of address. Telephone:			ARIZ	0	S
E-mail Address:			-11	بب	
I (We) intend to hold the claims(s) and/or site(s) listed below for the calcille a Notice of Intent to Hold in the county where the claim (s) is located Reason for filing a Notice of Intent to Hold instead of an assessment we Maintenance fee was paid to maintain claim(s) during this assessment will or tunnel sites. Claim(s) was located during the current assessment year. BLM has deferred assessment work (attach copy of decision grant deferment including date petition was filed.)	ork filing (che nent year.	ck one):			

Line No.	AMC NUMBER	CLAIM/SITE NAME	COUNTY RECORDER DATA (If available)	TWP	RNG	SEC
11	357840	John Wayne	LA PAZ	41	2 W	25
2	357879	BAIN MAKER	LR PAZ	41	21 W	3/4/2
3			¥			10 (112
4						
5						
6						
7						
8						
9			,			
10	A					

Form: MCF110 Revised July 2014 Page 1 of 2

NOTICE OF INTENTION page 2	N TO HOLD MINING	CLAIMS/SITES			
			BLM Date Stamp	PHOENIX, ARIZONA	DILL SUN LING
		7 21			₩ 13 × 15 × 15 × 15 × 15 × 15 × 15 × 15 ×
1. State of Arizona, Cou	Inty of Conf		·		
2. I (Name) <u>GYEŞ</u> 3. Reside at (Address)	PA ROV. U	441			
City <u>Lh Ch h to</u> say that I am a citizen on notice, subject to the prostatements with the United Statements with the United Stat	County 6 2 of the United States,	more than eighteen ye	pars of age, that a pertaining to the fil	ing of false, fict	itious, or fraudulen
4. Owner's name and a	ddress (If not shown	n in Items 1-3 above).			
5. Dated: 6 /22/2	Signature:	B			
		No. of C	laims:	x \$10 =	
Bureau of Land Mana Arizona State Office	gement	Check No):]	nit.	
www.blm.gov/az		Receipt N	To.:		
•		For BLM	Use Only		





1013



85004

U.S. POSTAGE PAID EHRENBERG, AZ 85334



Bureau of Land Management

SAZ State office

North Contral, are Suite 800

MINING Claims

United States Department of the Interior Bureau of Land Management

Receipt

DIV OF LANDS, MINRLS & ENERGY ONE N CENTRAL AVE PHOENIX, AZ 85004 -4427 Phone: 602-417-9200

No:

3917578

Transaction #: 4027046

Date of Transaction: 08/02/2017

CUSTOMER:

GREG LACEY

PO BOX 446

EHRENBERG,AZ 85334-0446 US

LINE #	QTY	DESCRIPTION	REMARKS	UNIT PRICE	TOTAL		
1	1.00	LOCATABLE MINERALS / MINING CLAIMS- NOT NEW-UNADJUD,ONE AUTH NO. ONLY / MINING CLAIM MONEY RECEIVED CASES: AMC357880/\$20.00	WAIVER 2018 /	- n/a -	20.00		
	TOTAL: \$20.0						

PAYMENT INFORMATION								
1	AMOUNT:	20.00	POSTMARKED:	N/A				
	TYPE:	CHECK	RECEIVED:	08/01/2017				
	CHECK NO:	24182798297						
	NAME:	LACEY, GREG						
		PO BOX 446						
		EHRENBERG AZ 85334-0446 US						

	REMARKS	
9		

This receipt was generated by the automated BLM Collections and Billing System and is a paper representation of a portion of the official electronic record contained therein.

Form 3830-2 (October 2013)

UNITED STATES DEPARTMENT OF THE INTERIOR BUREAU OF LAND MANAGEMENT



FORM APPROVED OMB NO. 1004-0114 Expires: October 31, 2016

BLM RECORDATION SERIAL NUMBER

MAINTENANCE FEE WAIVER CERTIFICATION

SEE INSTRUCTIONS ON PAGE 2

Т	hic emall	miner waiver	is filed for th	e assessment ve	ar heginning	on September 1	. 2015	and ending on September	1, 2016

2. The undersigned and all related parties owned ten or fewer mining claims, mill, or tunnel sites located and maintained on Federal lands in the United States of America on September 1, 2015

3. The undersigned have performed the assessment work required by law for each mining claim listed prior to filing this waiver and understand that by filing this form, the undersigned must file an affidavit of assessment work with the Bureau of Land Management (BLM) by the December 30th following the filing of this waiver.

4. The undersigned understand that if the assessment work obligation has not yet come due under 30 U.S.C. 28 (for those claims in their first assessment year only), a notice of intent to hold reciting this condition must be recorded by the December 30th following the filing of this waiver.

5. The undersigned understand that mill and tunnel sites may also be listed on this waiver and be waived from payment of the maintenance fee, and that a notice of intent to hold for these sites is required to be filed with the BLM by the December 30th following the filing of this waiver.

6. The undersigned understand and acknowledge that pursuant to 43 U.S.C. 1212 and 18 U.S.C. 1001, the filing or recording of a false, fictitious, or fraudulent document with the BLM may result in a fine of up to \$250,000, a prison term not to exceed five years, or both.

7. The mining claims, mill or tunnel sites for which this waiver from payment of the maintenance fees is requested are:

CLAIM OR SITE NAME

· John WAYNE	AMC	357 880	!
- RAINMAKER	AMC	357 875	7
5.		70 70 70	-
J.			
5.		2 8	
5.			<u> </u>
7.		R	1A
3.		Z0N	7
).		D OI C	
10.		တ	
The owner(s) (claimants) of the above mining claims and sites are:	\bigcap		
	D L		
Greg LACEY	A P	2.0'	
POBEX 44 (EHBPNDAG	r's Signature)	85334
(Owner's Mailing Address)	(City)	(State)	(Zip Code)
(Owner's Name - Please Print)	(Owne	er's Signature)	
	(City)	(State)	(Zip Code)
(Owner's Mailing Address)	(City)	(State)	(21) 6000)
O IN PLAN	(Onme	er's Signature)	
(Owner's Name - Please Print)	(Owin	of 3 Digitates)	
(Owner's Mailing Address)	(City)	(State)	(Zip Code)
~			
(Owner's Name - Please Print)	(Owne	er's Signature)	
INTER	(City)	(State)	(Zip Code)
(Continued on page 2) (Owner's Mailing Address)	ne (City)	(Diaic)	
(Continued on page 2)			NN
			OM



U D STATES DEPARTMENT OF THE INTERIOR BUREAU OF LAND MANAGEMENT

MAINTENANCE FEE WAIVER CERTIFICATION

FORM APPROVED OMB NO. 1004-0114 Expires: October 31, 2016

SEE	INSTE	RUCTIONS	ON PAGE 2

. This small miner waiver is filed for the assessment year beginning on September 1.	2017	and ending on September 1,	, dere	٥.
--	------	----------------------------	--------	----

2. The undersigned and all related parties owned ten or fewer mining claims, mill, or tunnel sites located and maintained on Federal lands in the United States of America on September 1, 295

3. The undersigned have performed the assessment work required by law for each mining claim listed prior to filing this waiver and understand that by filing this form, the undersigned must file an affidavit of assessment work with the Bureau of Land Management (BLM) by the December 30th following the filing of this waiver.

4. The undersigned understand that if the assessment work obligation has not yet come due under 30 U.S.C. 28 (for those claims in their first assessment year only), a notice of intent to hold reciting this condition must be recorded by the December 30th following the filing of this waiver.

5. The undersigned understand that mill and tunnel sites may also be listed on this waiver and be waived from payment of the maintenance fee, and that a notice of intent to hold for these sites is required to be filed with the BLM by the December 30th following the filing of this waiver.

The undersigned understand and acknowledge that pursuant to 43 U.S.C. 1212 and 18 U.S.C. 1001, the filing or recording of a false, fictitious, or fraudulent document with the BLM may result in a fine of up to \$250,000, a prison term not to exceed five years, or both.

CLAIM OR SITE NAME	BLM I	BLM RECORDATION SERIAL NUMBER			
	AMC	357 480			
1. JOHN WAYNE 2. RAIN MAKER	AMC	357 879			
3.		<u> </u>	<u> </u>		
4.		0 5			
5.		2 2	y		
6.			Ti di		
7.		ט 🖺	TI		
8.		9 N H	a contract of the contract of		
9.		> J ()			
10.					
The owner(s) (claimants) of the above mining claims and sites are: (Owner's Name - Please Print) (Owner's Mailing Address) (Owner's Name - Please Print)	EHNEN berg (City)	owner's Signature) (State)	75337 (Zip Code)		
(Owner's Mailing Address)	(City)	(State)	(Zip Code)		
(Owner's Name - Please Print)	(0	wner's Signature)			
(Owner's Mailing Address)	(City)	(State)	(Zip Code)		
(Owner's Name - Please Print)	(O	wner's Signature)			
(Owner's Mailing Address)	(City)	(State)	(Zip Code)		

	PHOENIX, ARIZON Rited Staffer ons and per d States, a	BUNANCE THAN AND THE PROPERTY OF THE PROPERTY
en of the U	Rited Staffes	A RECEIVED
en of the U	Rited Staffes	A RECEIVED
en of the U	Rited Staffes	A RECEIVED
en of the U	Rited Staffes	A RECEIVED
en of the U	Rited Staffes	A RECEIVED
en of the U	Rited Staffes	A RECEIVED
en of the Ur	Rited Staffes	s, more than
en of the Ur	Rited Staffes	s, more than
en of the Ur	Rited Staffes	s, more than
en of the Ur	Rited Staffes	s, more than
en of the Ur the provision th the United	rited States ons and pe d States, a	s, more than naities of 18
	ment, are s	and at the situated in the
TWP	RNG	SEC
41	2W	25,
4N	21W	5/W/74
//		6125
-	-	-
-		
	TWP	4N 2W

Form: MCF108 Revised July 2014 Page 1 of 2



			•				1	
				1				
				BLM				
				Date	. •		,	
				Stamp	-0	Ħ	E K	
					Ξ		IX	
				}	m		722	
		,].	PHOENIX		S. €	
					,	٥	<u> </u>	
								
					7.	U	30	
7					 	<u>~</u>		-
					- ₹	(N	िं	-
8								_
				•				
9								
10	İ							
		dates starting at 12 o'clock noo				40 -1-1-	-le	
G 12	les Linga	persons were employed to per				g nerein		
B. Tha	it the work and	improvements performed were	E UVET DU	TIN JEM	BUNG		-	
	e les 1	aid of the	5					
9. Dat	ed: 2////7	Signature:		~~~	() 21	7.0		
SUB S	CRIBED AND	SWORN TO before me, a Not	ary Public, this	_ <u></u>	y of V	W)	20(2
	21	Lange			¥			
Ву:	oreg	ourly						
.	. Dublic U	The one d. C	Bimen	ta om	THI	ELMA L	ARMENT	Α
Notar	y Public		9 4/1	p (2)	TON PER	ARY PUBL LA PAZ C	IC, ARĮZON	IA
Mv Co	ommission Exp	pires <u>NO7/130</u>	<u> 2018</u>		沙》 My	Commiss	ion Expires	.
, 5		,	·	20 29,		loven	20.2018	
			No. of C	laims:	x \$10) = <u>B</u>	900.	
Rures	au of Land Ma	inagement .	Check N	G. M. O.	Init.	\ d	L	1
	na State Offic					OW /	74	
	blm.gov/az		Receipt	No.: <u>35</u> 82	242			
			For BLM	Use Only				1

Form: MCF108 Revised July 2014 Page 2 of 2

This form is available from the Arizona Geological Survey and may be reproduced.

2016-07001

Pose 1 of 2
Requested B res Lacey 357879


SHELLY D BAKER, RECORDER

OFFICIAL RECORDS OF LA PAZ COUNTY, AZ

05-24-2016 11:50 AM Recording Fee \$10.00

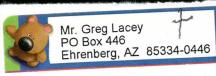
NOTICE OF INTENTION TO HOLD MINING CLAIMS/SITES When Recorded Return Document to: URLY FO BOL 446 EHREN BENG AL 85334	BLM Date Stamp	PHOENIX, ARIZ	2016 JUN - 9 102	RECEIVED
Check here if this is a change of address. Telephone:	And the second s	ONA	2: 58	FFICE
E-mail Address:				31.3
I (We) intend to hold the claims(s) and/or site(s) listed below for the cale file a Notice of Intent to Hold in the county where the claim (s) is located Reason for filing a Notice of Intent to Hold instead of an assessment wo Maintenance fee was paid to maintain claim(s) during this assessment will or tunnel sites. Claim(s) was located during the current assessment year. BLM has deferred assessment work (attach copy of decision grantideferment including date petition was filed.)	l. rk filing (check dent year.	one):		

Line No.	AMC NUMBER	CLAIM/SITE NAME	COUNTY RECORDER DATA (If available)	TWP	RNG	SEC
1	357889	John WAYNE	WA PAZ	4N	2W	25
2	35787	John WAYNE RAINMAKER	41 PAZ	4N	21W	1/4 00
3						
4						W. 22241 V
5						wa e
6						
7	erakan di					
8						
9						
10	Aller					



NOTICE OF INTENTION TO HOLD MINING CLAIMS page 2	S/SITES					7
	BL Da Sta			PHOENIX, ARIZONA	7016 JUN -9	NECEN BLM AZ STO
1. State of Arizona, County of LA PAZ 2. I (Name) GY OG LACEY 3. Reside at (Address) MO MOX 44		.:		RIZONA	D 2: 58	
3. Reside at (Address) County FAZ: say that I am a citizen of the United States, more than notice, subject to the provisions and penalties of 18 U statements with the United States, are true and correct. 4. Owner's name and address (If not shown in Items	State <u>A Z</u> zip <u>f</u> n eighteen years of l.S.C. 1001 pertain ct according to the	age, that all or ing to the filling to the filling best of my kr	of the fac g of false	ts set re , fictitic	orm in t ius, or f	nis raudulent
5. Dated: 5/1/16/Signature:						
Bureau of Land Management Arizona State Office www.blm.gov/az	No. of Claims: Check No: Receipt No.: For BLM Use On	In	x \$10 = it			

Form: MCF110 Revised July 2014 Page 2 of 2





CLAIM RENEWAL



Flat Rate Envelope

Apply Priority Mail Postage Her



1021



U.S. POSTAGE PAID EHRENBERG, AZ 85334 JUN 06, 16 AMOUNT

\$5.98

Expected Delivery Day: 06/07/2016

USPS TRACKING NUMBER



9505 5124 2751 6158 0196 57



-- --- map out treing trian trianer entrere y

Flat Rate Envelope

Visit us at usps.com

PLEASE PRESS FIRMLY

PLEASE PRESS FIRMLY

PHOENIX, ARIZONA

1016 JUN -9 P 2: 54

BFW VS 23VIE DEELCE BECEINED





PS00001000064

package is the property of the U.S. Postal Service® and is rided solely for use in sending Priority Mail.®Misuse may rigiation of federal law. This package is not for resale.

United States Department of the Interior Bureau of Land Management

Receipt

DIV OF LANDS, MINRLS & ENERGY ONE N CENTRAL AVE PHOENIX, AZ 85004 -4427 Phone: 602-417-9200

No:

3582523

Transaction #: 3685551 **Date of Transaction:** 06/10/2016

CUSTOMER:

GREG LACEY PO BOX 446

EHRENBERG, AZ 85334-0446 US

LINE #	QTY	DESCRIPTION	REMARKS	UNIT PRICE	TOTAL
1	1.00	AUTH NO. ONLY / MINING CLAIM	WAIVER-2 2017 / POL - 2 2016 / NOI - 2 2016	- n/a -	20.00
			TOTA	L:	\$20.00

	PAYMENT INFORMATION						
1	AMOUNT:	20.00	POSTMARKED:	06/06/2016			
	TYPE:	CHECK	RECEIVED:	06/09/2016			
	CHECK NO:	23658141330					
	NAME:	LACEY, GREG					
		PO BOX 446					
		EHRENBERG AZ 85334-0446 US					

REMARKS	

This receipt was generated by the automated BLM Collections and Billing System and is a paper representation of a portion of the official electronic record contained therein.

Form 3830-2 (October 2013)

UNITED STATES DEPARTMENT OF THE INTERIOR BUREAU OF LAND MANAGEMENT

MAINTENANCE FEE WAIVER CERTIFICATION



357879 FORM APPROVED OMB NO. 1004-0114 Expires: October 31, 2016

SEE INSTRUCTIONS ON PAGE 2

This small miner waiver is filed for the assessment year beginning on September 1, 2015 and ending on September 1, 2016

2. The undersigned and all related parties owned ten or fewer mining claims, mill, or tunnel sites located and maintained on Federal lands in the United States of America on September 1, 2015

3. The undersigned have performed the assessment work required by law for each mining claim listed prior to filing this waiver and understand that by filing this form, the undersigned must file an affidavit of assessment work with the Bureau of Land Management (BLM) by the December 30th following the filing of this waiver.

4. The undersigned understand that if the assessment work obligation has not yet come due under 30 U.S.C. 28 (for those claims in their first assessment year only), a notice of intent to hold reciting this condition must be recorded by the December 30th following the filing of this waiver.

5. The undersigned understand that mill and tunnel sites may also be listed on this waiver and be waived from payment of the maintenance fee, and that a notice of intent to hold for these sites is required to be filed with the BLM by the December 30th following the filing of this waiver.

6. The undersigned understand and acknowledge that pursuant to 43 U.S.C. 1212 and 18 U.S.C. 1001, the filing or recording of a false, fictitious, or fraudulent document with the BLM may result in a fine of up to \$250,000, a prison term not to exceed five years, or both.

7. The mining claims, mill or tunnel sites for which this waiver from payment of the maintenance fees is requested are:

CLAIM OR SITE NAME	BLM RE	CORDATION SERIA	LNUMBER
· JOHN WAYNE	Am	c 3578	80 .
. BHIN MAKER	Harc	3578	579
. 4			
		7 8	
		3	3
i. Q		OCT	A.Z
7.		 -	S.G.
3.		2	<u> </u>
).			
0.		2: -	<u> </u>
Owner's Mailing Address)	EHRENBERG (City)	ner's Signature) (State)	853- (Zip Code)
(Owner's Name - Please Print)		ner's Signature)	
(Owner's Mailing Address)	(City)	(State)	(Zip Code)
(Owner's Name - Please Print)	(Ow	ner's Signature)	
(Owner's Mailing Address)	(City)	(State)	(Zip Code)
/			
(Owner's Name - Please Print)	(Ow	mer's Signature)	
(Owner's Name - Flease Finit)		1.410	

(Owner's Name - Please Print)	(Owner's Signature)		
			(7:- C-1
(Owner's Mailing Address)	(City)	(State)	(Zip Cod
(Owner's Name - Please Print)	(Ow	ner's Signature)	
(Owner's Mailing Address)	(City)	(State)	(Zip Cod
(Owner's Name - Please Print)	(Ow	ner's Signature)	3
(Owner's Mailing Address)	(City)	(State)	(Zip Coo
		×	Z ST
(Owner's Name - Please Print)	(Ow	mer's Signature)	E E
Con CY	*	N 0	
(Owner's Mailing Address)	(City)	(State)	-(Zip Co

INSTRUCTIONS

- 1. This certification is made under the provisions of 43 U.S.C. § 1744 and 30 U.S.C. §28-28k and the regulations thereunder (43 CFR Part 3830).
- 2. The claimant(s) must fill in the dates in paragraph 1 for the beginning and ending of the assessment year for which this waiver is sought.
- 3. The claimant(s) must fill in the date in paragraph 2 for the beginning of the assessment year for which this waiver is sought.
- 4. All claim and site names and BLM serial numbers must be listed for the mining claims, mill sites, and tunnel sites for which the waiver is sought.
- 5. All owners of the mining claims, mill sites, and tunnel sites and their addresses must be given.
- 6. This waiver form must be signed by all the claimants or their designated agent, in original form. If an agent is designated, a notarized designation of agent, signed by all of the claimants with proper address given, must be submitted with this waiver.
- 7. This form must be filed no later than September 1st for the upcoming assessment year in the BLM State Office where the mining claims or sites are recorded, or the waiver cannot be granted by the BLM. (Example: To obtain a waiver for the assessment year 2012, which begins on September 1, 2011, you must qualify for and file for a waiver no later than September 1, 2011, in the proper BLM State Office.)
- 8. For all mining claims which require assessment work, you must record an affidavit of labor on or before the December 30th immediately following the filing of this waiver. For all other mining claims or sites waived, you must record a notice of intent to hold on or before the December 30th immediately following the filing of this waiver.
- 9. Mill and tunnel sites may also be listed on this waiver and be waived from payment of the maintenance fee. A notice of intent to hold for these sites is required to be filed by the December 30th following the filing of this waiver.

FOR OFFICIAL USE ONLY



PHOENIX AZ 852

13 OCT 2015 FM 9 I

BLM AZ STATE OFFICE ARIZONA STATE ARTHUR SUITE 800 ONE N. CENTIME AND SUITE 800 PHOENIX AZ 85 MAY 11116 -

יון יון יוון יוון יוון יולא אין שומיליליייין וווייין יוו

UNITED STATES DEPARTMENT OF THE INTERIOR BUREAU OF LAND MANAGEMENT



FORM APPROVED OMB NO. 1004-0114 Expires: February 28, 2010

MAINTENANCE FEE WAIVER CERTIFICATION

SEE INSTRUCTIONS ON REVERSE

1. This small miner waiver is filed for the assessment year beginning at noon on September 1, 2015.

2. The undersigned and all related parties owned ten or fewer mining claims, mill, or tunnel sites located and maintained on Federal lands in the United States of America on September 1, 2022

3. The undersigned have performed the assessment work required by law for each mining claim listed prior to filing this waiver and understand that by filing this form; an affidavit of assessment work must be recorded by the December 30th following the filing of this waiver.

4. The undersigned understand that if the assessment work obligation has not yet come due under 30 U.S.C. 28 (for those claims in their first assessment year only); a notice of intent to hold reciting this condition **must** be recorded by the December 30th following the filing of this waiver.

5. The undersigned understand that mill and tunnel sites may also be listed upon this waiver and be waived from payment of the maintenance fee; and that a notice of intent to hold for these sites is required to be recorded by the December 30th immediately following the filing of this waiver.

6. The understand and acknowledge that pursuant to 43 U.S.C. 1212 and 18 U.S.C. 1001; the filing or recording of a false, fictitious, or fraudulent document with the Bureau of Land Management may result in a fine of up to \$250,000, a prison term not to exceed five years, or both.

	CLAIM OR SIT	E NAME		BLM REC	ORDATION SE	RIAI MIMOR
1. JOHN WA	yNe		1/	AMC	d	
2. RAIN MA	/		ν	AMO	357 8	80
3.	Nen			AMC	2517	3/4
4.			4			
5.		*				
6.						
7.						
8.						2,
9.						
10.						
The owner(s) (claimants) of th	e shove mining alaims	and sites and)	
Grea LAC	EV	and sites are:	W M =	X		
PO BOX 45	Name - Please Print)		1 10 4	(Owner's S	Signature)	
EHRENberg (Str	reet or P.O. Box)	85334				
(City)	(State)	(Zip Code)				
					-1	ŗ-,
(Owner's	Name - Please Print)			(Owner's S		. m. 2
(Str	eet or P.O. Box)					
(City)	(State)	(Zip Code)			20	
						()
(Owner's	Name - Please Print)				ei N	-
(Owner's	Name - Please Print)			(Owner's S	ignature) (1	()
(Str	eet or P.O. Box)		-			
(City)	(6)	(7: 0)				
(Continued on page 2)	(State)	(Zip Code)	2 1 00% I			
on page 2)		36	.P 1 2010			
		BY:	RZ		Mar	- RE 9

(Owner's Name - Please Print)	(Own	er's Signature)	
(Street or P.O. Box)	(City)	(State)	(Zip Code)
(Owner's Name - Please Print)	(Own	er's Signature)	
(Street or P.O. Box)	(City)	(State)	(Zip Code)
(Owner's Name - Please Print)	(Own	er's Signature)	
(Street or P.O. Box)	(City)	> (State)	(Zip Code)
(Owner's Name - Please Print)	(Own	er's Signature)	5.7
(Street or P.O. Box)	(City)	(State)	(Zip Code)

INSTRUCTIONS

- This certification is made under the provisions of § 1744 of Title 43 and § 28-28k of Title 30 of the United States Code; and the regulations thereunder (43 CFR Part 3830).
- 2. The claimant(s) must fill in the dates in paragraph 1 for the beginning and ending of the assessment year for which this waiver is sought.
- The claimant(s) must fill in the date in paragraph 2 for the beginning of the assessment year for which this waiver is sought.
- All claim and site names and Bureau of Land Management (BLM) serial numbers must be listed for the mining claims, mill sites, and tunnel sites for which the waiver is sought.
- All owners of the mining claims, mill sites, and tunnel sites and their addresses must be given.
- 6. This waiver form must be signed by all the claimants or their designated agent, in original form. If an agent is designated, a notarized designation of agent, signed by all of the claimants with proper address given, must be submitted with this waiver.
- 7. This form must be filed no later than September 1st for the upcoming assessment year in the BLM State Office where the mining claims or sites are recorded, or the waiver cannot be granted by the BLM. (Example: to obtain a waiver for the assessment year 2000, which begins at noon on September 1, 1999, you must qualify for and file for a waiver no later than September 1, 1999, in the proper BLM State Office).
- 8. For all mining claims which require assessment work, you must record an affidavit of labor on or before the December 30th immediately following the filing of this waiver. For all other mining claims or sites waived, you must record a notice of intent to hold on or before the December 30th immediately following the filing of this waiver.
- 9. Mill and tunnel sites may also be listed upon this waiver and be waived from payment of the maintenance fee. A notice of intent to hold for these sites is required to be filed by the December 30th following the filing of this waiver.

NOTICE/BURDEN HOURS STATEMENT

The Privacy Act of 1974, as amended, and the regulation in 43 CFR 2.48(d) provide that you be furnished the following information in connection with the information required by this certification of waiver from rental fees.

AUTHORITY: 30 U.S.C. 28-28k; 43 U.S.C. 1201, 1457, 1740, and 1744; and 43 CFR 3830.

PRINCIPLE PURPOSE: This information is to be used to verify that the owner(s) (claimants) of a mining claim has complied with 30 U.S.C. 28f and is entitled to perform assessment work in lieu of paying the maintenance fee for the mining claims listed on this form.

ROUTINE USE: (1) Adjudication of the claimant(s) certification of waiver from paying the maintenance fee otherwise required by 30 U.S.C. 28f. (2) Disclosure may be made to appropriate Federal agencies when location is made within the agency's geographic area of responsibility. (3) Information from the record and/or the record will be transferred to the appropriate Federal, State, or local agency, or a member of the public in response to a specific request for pertinent information. (4) Information may also be provided to the Department of Justice or in a proceeding before a court or adjudicative body; or to Federal, State, local or foreign agencies when needed for enforcement of civil or criminal codes or applicable regulations concerning title rights upon the public land.

EFFECT OF NOT PROVIDING INFORMATION: Disclosure of this information is required by 30 U.S.C. 28f and 43 CFR Part 3830 for those qualified claimants wishing to take the small miner waiver allowed. Failure to supply the information required in this form to support the claimants certification of waiver from payment of the otherwise required maintenance fees will result in the waiver being disallowed and the mining claims subject to forfeiture by BLM under 30 U.S.C. 28i.

The Paperwork Reduction Act of 1995 requires us to inform you that:

This information is being collected to allow the BLM to determine if you qualify for a waiver from the payment of \$100 per mining claim or site maintenance fee established in 30 U.S.C. 28f and the implementing regulations at 43 CFR 3830. A response to this request is required in accordance with the statute to obtain your benefit.

BLM would like you to know that you do not have to respond to this, or any other, Federal agency-sponsored information collection unless it displays a currently valid OMB control number.

Public reporting burden for this form is estimated to average 20 minutes (.33 hours) per response, including time to review instructions, gathering and maintaining data, and completing and reviewing the form. Direct comments regarding this burden estimate, or any other aspect of this form, to the U.S. Department of the Interior, Bureau of Land Management, (1004-0114) Bureau Information Collection Clearance Officer (WO-630), Mail Stop 401 LS, 1849 C St, N.W., Washington, D.C. 20240.

FOR OFFICIAL USE ONLY

Pose 1 of 1
Requested By: Gres Locey
SHELLY D BAKER, RECORDER
DEFICIAL RECORDS OF LA PAZ COUNTY, AZ 04-09-2015 10:24 AM Recording Fee \$10.00

When Recorded Return Document to: (7Al q LACLY PSI Box 44 (E HREN berf Az 85334)	BLM Date Stamp		MIS NAY 20 P 2	
Check here if this is a change of address. Telephone:		.)-	25	
E-mail Address the real rain Mexer a GMAIL, COM				
I (We) intend to hold the claims(s) and/or site(s) listed below for the cale file a Notice of Intent to Hold in the county where the claim (s) is located Reason for filing a Notice of Intent to Hold instead of an assessment wor Maintenance fee was paid to maintain claim(s) during this assessment will or tunnel sites. Claim(s) was located during the current assessment year. BLM has deferred assessment work (attach copy of decision granting deferment including date petition was filed.)	rk filing (che ent year.	eck one):		11

Line No.	AMC NUMBER	CLAIM/SITE NAME	COUNTY RECORDER DATA (If available)	TWP	RNG	SEC
1	357880	John WAYNE	LA PAZ	41	2W	25
2	357879	RAIN MAKE	LA PAZ	411	2/10	S/W
3				1/	21 10	14 012
4						
5						
6						
7					-	
8						
9						
10						

Not processed. No fees received Document Not necessary

Form: MCF110 Revised Jan. 2006 Page 1 of 2

Form 3830-4 (October 2013)

UNI STATES DEPARTMENT OF THE INTERIOR BUREAU OF LAND MANAGEMENT

FORM APPROVED OMB NO.: 1004-0114 Expires: October 31, 2016

AFFIDAVIT OF ANNUAL ASSESSMENT WORK

2015-1432 2015-01432 WHEN RECORDED, MAIL DOCUMENT TO: Pose 1 of 3 Requested By: Grea Lacey SHELLY D BAKER, RECORDER OFFICIAL RECORDS OF LA PAZ COUNTY, AZ 04-07-2015 10:24 AM Recording Fee \$15.00 ADDRESS: PO BOX 446 CITY, STATE, ZIP: EHRENDERG AZ 8535 FOR COUNTY RECORDER'S USE No. of Claims x \$10/claim Total due BLM \$ 20.00 TO ALL WHOM IT MAY CONCERN: 1. The undersigned certifies that at least \$100 per claim was expended for development, labor and improvements, or equivalent value added, as the annual assessment work for the assessment year ending September 1, 2415 for the following contiguous unpatented mining claim(s), located in the County of LA VAZ, in the State of ARIZONA Sec Mer **County Recordation** BLM Serial No. Name of Claim Example: 13N 5E 14 MDM Book and Page No. Date AME 357879 2 UI (Continued on page 2) RECEIPT # 330/686

2. Type of labor and improvements (specify what was done and give the total value for that labor and improvement to show at least \$100 for each claim). If a geological, geochemical, or geophysical survey was performed, as per 30 U.S.C. 28-1, reference the title of the report of survey, give cost and date of the survey and report, and indicate it was filed with the County Recorder:

Description of Work Performed	Value of Work Performed	Date Work Was Performed
OVER HURSEN REMOUNE	\$200.0e	3-17-2015

Name (please print)	Current Mailing Address (please print) Current Mailing Address (please print) 853.
Y /	
Name and mailing address of each	ch person who holds and claims the subject mining claim(s) for the valuable
minerals contained merein. Be s	sure to indicate if there is a change of address:
Name (please print)	Current Mailing Address (please print)
Name (please print)	sure to indicate if there is a change of address:
Name (please print)	Current Mailing Address (please print)

(Continued on page 3)

markings sufficient to appropriately declaim(s).	signate the corner of the claim to which it pertains and the name of the
I hereby certify under penalty of perforegoing statements are true and corre	
(Signature of person responsible for	r above statement) Date: 3-18-2815
Title 18 U.S.C. 1001 and 43 U.S.C. 1212 magency of the United States any false, fictition	ke it a crime for any person knowingly and willfully to make to any department or s or fraudulent statements or representations as to any matter within its jurisdiction.
	Notary Block
By: (Signature of Affiant)	this 16 day of May 20 15
h (THELMA L ARMENTA NOTARY PUBLIC, ARIZONA LA PAZ COUNTY My Commission Expires November 30, 2018
	INSTRUCTIONS
 3835). Since local and State laws mare located to ensure all applicable learned to ensure all applicable learned. The claimant(s) must fill in the date where the claims are located. All claim names, BLM serial number listed for the claims pertaining to thin the claimant(s) must complete parage benefit the subject mining claims. The amount of labor or improvements cannount of labor or improvements and current mailing address shall be the owner's Be sure to note if there has been a channel cannot be sure to note if there has been a channel cannot be sure to not eight another type of affidavit of assessment must be filed with the BLM on or beform mill or tunnel sites, a separate not Requirements for filing a notice of improvements. 	in paragraph 1 for the applicable assessment year and the county and state is, legal descriptions, and original county recording information must be assessment notice. I raph 2 listing all labor or improvements which was performed on or did a value and date of the labor or improvements must also be listed. The total a be listed, but the total expenditure must equal at least \$100 for each claim. I sees of the person(s) performing the labor shall be listed in paragraph 3. I so of each owner (claimant) of the claims shall be listed in paragraph 4. The address and not the address of an agent or anyone representing the claimant. I sugge of address. I with the date it was verified that all monuments required by law were properly mat corners were appropriately designated for all claims listed. I claims listed it work that you file or will file in the county where each claim is located, one December 30 of the calendar year in which the assessment year ends. I deep the found at 43 CFR 3835.33. In listed must be remitted to the BLM along with this or any other affidavit
(Continued on page 4)	(Form 3830-4, page 3)

United States Department of the Interior Bureau of Land Management

Receipt

LANDS/RECREATION & PLANNING ONE N CENTRAL AVE PHOENIX, AZ 85004 -2203 Phone: 602-417-9200

No:

3301686

Transaction #: 3398627
Date of Transaction: 05/21/2015

CUSTOMER:

GREG LACEY
PO BOX 446
EHRENBERG,AZ 85334-0446 US

LINE #	QTY	DESCRIPTION	REMARKS	UNIT PRICE	TOTAL
1	1.00	AUTH NO. ONLY / MINING CLAIM	MAINT FEE WAIVER (2) 2016 / POL (2) 2015 / NOI (2) 2015	- n/a -	20.00
			TOTA	L:	\$20.00

		PAYMENT INFORMATION		
1	AMOUNT:	20.00	POSTMARKED:	05/18/2015
	TYPE:	CHECK	RECEIVED:	05/20/2015
	CHECK NO:	22673621766		
	NAME:	LACEY, GREG		
		PO BOX 446 EHRENBERG AZ 85334-0446 US		

REMARKS	

This receipt was generated by the automated BLM Collections and Billing System and is a paper representation of a portion of the official electronic record contained therein.



Pase 1 of 3
Pase 1 of 3
Requested By Grea Lacey
SHELLY D BAKER, RECORDER
OFFICIAL RECORDS OF LA PAZ COUNTY, AZ
04-09-2015 10:24 AM Recording Fee \$10.00

When Recorded Mail to Name: (7/// Address: State Zip Code:

MAINT Fee WAIVER

Document Title



Pose 1 of Fose 1 of Fose 1 of Fose 1 of Requested By: Grea Lacey SHELLY D BAKER, RECORDER OFFICIAL RECORDS OF LA PAZ COUNTY, AZ 04-07-2014 11:04 AM Recording Fee \$10.00

When Recorded Mail to:

Name: GRES LACE

Address: 10 Box 446

City: EARPW BOSTATE POL

Zip Code: Si 3334

BLM AZ STATE OFFICE

Document Title

Form 3830-2 (September 2010)

UNIT STATES DEPARTMENT OF THE INTERIOR BUREAU OF LAND MANAGEMENT

FORM APPROVED OMB NO. 1004-0114 Expires: August 31, 2013

MAINTENANCE FEE WAIVER CERTIFICATION

SEE INSTRUCTIONS ON PAGE 2

	3/// 2013	
1.	This small miner waiver is filed for the assessment year beginning on September 1, and ending on September 1,	
2	The undersigned and all related parties owned ten or fewer mining claims mill or tunnel sites located and maintained on Federal lands in the	

United States of America on September 1, 2014

3. The undersigned have performed the assessment work required by law for each mining claim listed prior to filing this waiver and understand that by filing this form, an affidavit of assessment work must be recorded by the December 30th following the filing of this waiver.

4. The undersigned understand that if the assessment work obligation has not yet come due under 30 U.S.C. 28 (for those claims in their first assessment year only), a notice of intent to hold reciting this condition must be recorded by the December 30th following the filing of this waiver.

5. The undersigned understand that mill and tunnel sites may also be listed upon this waiver and be waived from payment of the maintenance fee, and that a notice of intent to hold for these sites is required to be recorded by the December 30th immediately following the filing of this waiver.

6. The undersigned understand and acknowledge that pursuant to 43 U.S.C. 1212 and 18 U.S.C. 1001, the filing or recording of a false, fictitious, or

			a fine of up to \$250,000, a prison term not to exceed five years, or both. ent of the maintenance fees is requested are:
	CLAIM OR SIT		BLM RECORDATION SERIAL NUMBER
· JOHN	WAYNE		AMC 357880
	1 AKER		AMC 357879
			8 2 2 P
			# = 3
			M AZ ST
			_ N 7'm
0.			NED TE O
GREG (Owner's) PO 130X 4 (Stre EHREN burg (City)	Name - Please Print) H 6 et or P.O. Box) (State) ame - Please Print)	85334 (Zip Code)	(Owner's Signature)
(Owner 314	anc - Fease Fine)		(Owner 3 Signature)
(Stre	et or P.O. Box)		
(City)	(State)	(Zip Code)	
(Owner's N	ame - Please Print)		(Owner's Signature)
	et or P.O. Box)		APR 25 20%
(City)	(State)	(Zip Code)	Ph Ph
			BY:

(Owner's Name - Please Print)	(Owr	ner's Signature)	
(Street or P.O. Box)	(City)	(State)	(Zip Code)
(Owner's Name - Please Print)	(Owr	ner's Signature)	
(Street or P.O. Box)	(City)	(State)	(Zip Code)
(Owner's Name - Please Print)	(Owr	ner's Signature)	
(Street or P.O. Box)	(City)	(State)	(Zip Code)
(Owner's Name - Please Print)	(Owr	ner's Signature)	
(Street or P.O. Box)	(City)	(State)	(Zip Code)

- 1. This certification is made under the provisions of §1744 of Title 43 and § 28-28k of Title 30 of the United States Code; and the regulations thereunder (43 CFR Part 3830).
- 2. The claimant(s) must fill in the dates in paragraph 1 for the beginning and ending of the assessment year for which this waiver is sought.
- 3. The claimant(s) must fill in the date in paragraph 2 for the beginning of the assessment year for which this waiver is sought.
- 4. All claim and site names and Bureau of Land Management (BLM) serial numbers must be listed for the mining claims, mill sites, and tunnel sites for which the waiver is sought.
- All owners of the mining claims, mill sites, and tunnel sites and their addresses must be given.
- 6. This waiver form must be signed by all the claimants or their designated agent, in original form. If an agent is designated, a notarized designation of agent, signed by all of the claimants with proper address given, must be submitted with this waiver.
- 7. This form must be filed no later than September 1st for the upcoming assessment year in the BLM State Office where the mining claims or sites are recorded, or the waiver cannot be granted by the BLM. (Example: To obtain a waiver for the assessment year 2012, which begins on September 1, 2011, you must qualify for and file for a waiver no later than September 1, 2011, in the proper BLM State Office.)
- 8. For all mining claims which require assessment work, you must record an affidavit of labor on or before the December 30th immediately following the filing of this waiver. For all other mining claims or sites waived, you must record a notice of intent to hold on or before the December 30th immediately following the filing of this waiver.
- 9. Mill and tunnel sites may also be listed upon this waiver and be waived from payment of the maintenance fee. A notice of interest hold for these sites is required to be filed by the December 30th following the filing of this waiver.

FOR OFFICIAL USE ONLY

Feem 3830-4 (October 2013)

"ED STATES DEPARTMENT OF THE INTERIOR BUREAU OF LAND MANAGEMENT

FORM APPROVED OMB NO.: 1004-0114 Expires: October 31, 2016

AFFIDAVIT OF ANNUAL ASSESSMENT WORK

WHEN RECORDED, MAIL DO	CUMENT TO:
NAME: Treg LA	CEY
ADDRESS: PO BOX	446
CITY, STATE, ZIP: <u>FHREN</u>	berg AZ 85334

FOR COUNTY RECORDER'S USE

No. of Claims	2

x \$10/claim

Total due BLM \$ 🛇

TO ALL WHOM IT MAY CONCERN:

1. The undersigned certifies that at least \$100 per claim was expended for development, labor and improvements, or equivalent value added, as the annual assessment work for the assessment year ending September 1, 2014 for the following contiguous unpatented mining claim(s), located in the County of LA PAZ, in the State of ARIZONA

111C 33 /880 C	JOHN WAYNE	1 1 1			MDM	Book and Page No.	Date
17 18/15	JOHN WAYNE AIN MAKER	4 N	2 W	25 5W /4 0P 25	635R		Date
							page 1
						PHOENIX.	7
						IX. ARIZONA	ECEIVE

AFFEDAVET NOT ENTERED DN LR2000 DUE TO NOT SENT IN FOR SAME ASSESSMENT YEAR. PAYMENT SENT IN FOR ONLY NOI. NOT DUE FOR 2014.

2. Type of labor and improvements (specify what was done and give the total value for that labor and improvement to show at least \$100 for each claim). If a geological, geochemical, or geophysical survey was and report, and indicate it was filed with the County Recorder:

Description of Work Performed WER BURDEN REMEVAL 1/00 FACH CLAIM	Value of Work Performed \$200,00	Date Work Was Performed 3/25/2014

3. Nam	ne and mailing address of each person who performed the labor and improvements:
--------	---

Name (please print) (7/7/6 LACEY	Current Mailing Address (please print) ADBOX 446 EHRENDERS AZ
Name and mailing address of each	n person who holds and claims the subject mining claim(s) for the val
Name (please print) GRAG LACEY	Current Mailing Address (places at a
	7 Z C
	HOENIX.
	ARIZO
he undersigned testifies that on equired by law were erected upon to bject claim(s) or copies thereof we	the date of 5-05, 2063, all monument because the subject claim(s), and all notices required by law were posted on the subject, and at said date, each corner monument bore or contains

(Form 3830-4, page 2)

markings sufficient to appropriately designate the corner of the claim to which it pertains and the name of claim(s).	of the
(Signature of person responsible for above statement) Date: 3-26-2014	t the
Title 18 U.S.C. 1001 and 43 U.S.C. 1212 make it a crime for any person knowingly and willfully to make to any department of agency of the United States any false, fictitious or fraudulent statements or representations as to any matter within its jurisdiction	or
SUBSCRIBED AND SWORN TO before me, this	VA
INSTRUCTIONS 1. This is an optional form that may be used to satisfy the requirements for the Bureau of Land Management (BLM 3835). Since local and State laws may vary, you should contact your local and State agencies where the claims are located to ensure all applicable laws and requirements are satisfied. 2. The claimant(s) must fill in the date in paragraph 1 for the applicable assessment year and the county and state where the claims are located. 3. All claim names, BLM serial numbers, legal descriptions, and original county recording information must be listed for the claims pertaining to this assessment notice. 4. The claimant(s) must complete paragraph 2 listing all labor or improvements which was performed on or did benefit the subject mining claims. The value and date of the labor or improvements must also be listed. The total amount of labor or improvements can be listed, but the total expenditure must equal at least \$100 for each claim. 5. The names and current mailing addresses of the person(s) performing the labor shall be listed in paragraph 3. mailing address shall be the owner's address and not the address of an agent or anyone representing the claimant. 7. Paragraph 5 shall be completed to show the date it was verified that all monuments required by law were properly erected, all notices were posted, and that corners were appropriately designated for all claims listed. 8. An exact legible reproduction or duplicate (other than microfilm or other electronic media) of this affidavit or must be filed with the BLM on or before December 30 of the calendar year in which the assessment year ends. For mill or tunnel sites, a separate notice of intent to hold must be filed with the BLM on or before Pecember 30. A processing fee of \$10 for each claim listed must be remitted to the BLM along with this or affidavit of assessment work.	1
Continued on page 4) Polytonia (Form 3830-4, plage 3)	
> VI O	

NOTICES

THE PRIVACY ACT and 43 CFR 2.48(d) require that you be furnished with the following information in connection with the information requested by this form.

AUTHORITY: 30 U.S.C. §28-28d and 43 CFR part 3835 permit collection of the information requested by this form.

PRINCIPAL PURPOSE: The BLM will use the information you provide to document compliance with 43 U.S.C. 1744 and that assessment work has been completed in accordance with 30 U.S.C. § 28-28d and 43 CFR part 3835 in lieu of paying the maintenance fee for the mining claims listed on this form.

ROUTINE USES: The BLM will only disclose this information in accordance with the provisions at 43 CFR 2.56(b) and (c).

EFFECT OF NOT PROVIDING INFORMATION: Disclosure of the requested information is required by 30 U.S.C. § 28-28d and 43 CFR part 3835 for claimants qualified to perform assessment work in lieu of paying the maintenance fee. Failure to submit all the requested information or to complete this form will delay the BLM's processing of the form and may preclude the BLM's acceptance of the assessment work information, which may result in forfeiture of the mining claim(s) by the claimant.

THE PAPERWORK REDUCTION ACT requires us to inform you that:

Use of this form is optional. You must perform assessment if a waiver to pay the maintenance fee has been requested. This form is provided to help you attest that annual assessment work has been completed in lieu of paying the maintenance fee for your claim(s). Submission of the requested information is necessary to obtain or retain a benefit.

You do not have to respond to this or any other Federal agency-sponsored information collection unless it displays a valid OMB control number.

BURDEN HOURS STATEMENT: The estimated public reporting burden for this form is 30 minutes per response, including the time for reviewing instructions, gathering and maintaining data, and completing and reviewing the form. You may submit comments regarding the burden estimate or any other aspect of this form to: U.S. Department of the Interior, Bureau of Land Management (1004-0114), Bureau Information Collection Clearance Officer (WO-630), 1849 C Street, N.W., Room 2134LM, Washington, D.C. 20240.

BLM AZ STATE DEFICE
2010 APR 22 - P 2: 57
PHOENTX, ARIZONA

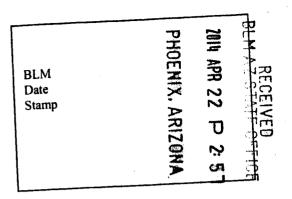
NOTICE OF INTENTION TO HOLD MINING CLAIMS/SITES When Recorded Return Document to:				
GREG LACEY PO BOX 446 EHRENBERG AZ 85334	BLM Date Stamp	PHOENIX.	2014 APR 22	BLM AZ ST
Check here if this is a change of address.		ARIZ	77	IVED ATE OF
E-mail Address		N N N	₹	FFIC
I (We) intend to hold the claims(s) and/or site(s) listed below for the calen file a Notice of Intent to Hold in the county where the claim (s) is located. Reason for filing a Notice of Intent to Hold instead of an assessment work Maintenance fee was paid to maintain claim(s) during this assessme Mill or tunnel sites. Claim(s) was located during the current assessment year. BLM has deferred assessment work (attach copy of decision granting deferment including date petition was filed.)	filing (check one): nt year.			ਜੀ filed or will

Line No.	AMC NUMBER	CLAIM/SITE NAME	COUNTY RECORDER	TIME		T -
1	357881	Tahu malus	DATA (If available)	TWP	RNG	SEC
2	357979	JOHN WAYNE RAIN MAKER	LA PAZ	4 N	2 W	25
3	2512//	KAIN MAKES		40	21 W	5/W/ 1/4 of 3
4						77 4. 7
5						
6						
7						
3						
-						

APR 25 2014

Form: MCF110 Revised Jan.2006 Page 1 of 2

NOTICE	OF INTENTION	TO HOLD MIN	NING C	LAIMS/SI	ES
page 2	0.		¥		



1. State of Arizona, County of LA PAZ 2.1 (Name)	
3. Reside at (Address) County State AZZip State AZZip being duly sworn, depose and City EHREN berg County States, more than eighteen years of age, that all of the facts set forth in this say that I am a citizen of the United States, more than eighteen years of age, that all of the facts set forth in this say that I am a citizen of the United States, more than eighteen years of age, that all of the facts set forth in this say that I am a citizen of the United States, are true and correct according to the best of my knowledge, information and belongers with the United States, are true and correct according to the best of my knowledge, information and belongers with the United States, are true and correct according to the best of my knowledge, information and belongers with the United States, are true and correct according to the best of my knowledge, information and belongers with the United States, are true and correct according to the best of my knowledge, information and belongers with the United States, are true and correct according to the best of my knowledge.	d en lief
4. Owner's name and address (If not shown in Items 1-3 above).	
5. Dated: 3 - 26 -21/7 Signature: 4.	<u>-</u>

Bureau of Land Management Arizona State Office www.az.blm.gov

> Form: MCF110 Revised Jan. 2006 Page 2 of 2



RECEIVED BLM AZ STATE OFFICE

PHOENIX. ARIZONANE N. Central Ave Suite 800

PHOENIX AZ

85004-2203

CLAIMS RENEWAL

United States Department of the Interior Bureau of Land Management

Receipt

LANDS/RECREATION & PLANNING ONE N CENTRAL AVE PHOENIX, AZ 85004 -2203 Phone: 602-417-9200

No:

3015952

Transaction #: 3105975
Date of Transaction: 04/23/2014

CUSTOMER:

GREG LACEY
PO BOX 446
EHRENBERG,AZ 85334-0446 US

LINE #	QTY	DESCRIPTION	REMARKS	UNIT PRICE	TOTAL
1	1.00	LOCATABLE MINERALS / MINING CLAIMS-NOT NEW-UNADJUD,ONE AUTH NO. ONLY / MINING CLAIM MONEY RECEIVED CASES: AMC357880/\$20.00	MAINT FEE WAIVER (2) 2015 / POL (2) 2014 / NOI (2) 2015 2014	- n/a -	20.00
TOTAL: S					\$20.00

	PAYMENT INFORMATION						
1	AMOUNT:	20.00	POSTMARKED:	04/21/2014			
	TYPE:	CHECK	RECEIVED:	04/22/2014			
	CHECK NO:	51035736791					
		LACEY, GREG PO BOX 446 EHRENBERG AZ 85334-0446 US					


	DEMADES	
	REMARKS	
L		

This receipt was generated by the automated BLM Collections and Billing System and is a paper representation of a portion of the official electronic record contained therein.

Form 3830-5a (June 2012)

UNITED STATES DEPARTMENT OF THE INTERIO BUREAU OF LAND MANAGEMEN

MAINTENANCE FEE PAYMENT FORM FOR PLACER MINING CLAIMS



Remitter Name: GREG LACEY Mailing Address: PO BOX 446		
City, State, Zip: EHRENBERG, AZ 85334-0446		
Check here if this is a change of address.	FOR COUNTY RECORD	ER'S USE
	No. of claims Total due BLM \$	280.00

- 1. The maintenance fee may be paid by cash, check, money order, Bureau of Land Management (BLM) Declining Deposit Account, or credit card (VISA, American Express, Discover, or MasterCard). Payments must be remitted to the BLM State Office where your claim or site is recorded and received on or before September 1. If the payment is mailed, the envelope must be postmarked by a bona fide delivery service on or before September 1 and received at the proper BLM State Office within 15 calendar days after the due date. Payments may also be made by telephone using a credit card. A complete listing of BLM State Offices with their addresses and phone numbers can be found at http://www.blm.gov.
- 2. The maintenance fee for the following claim(s) applies to the assessment year 2014

CLAIM NAME	BLM SERIAL NO.	ACRES IN CLAIM	PAYMENT DUE TO THE BLM (See Instructions on Page 2)
RAINMAKER	AMC357879	20.660	140.00
JOHN WAYNE	AMC357880	20.660	140.00
			2013 PHG
			05 W 328
			5 3 3 1 X.
			ARIN D TEM
			2:
			10E

Use a separate sheet for additional claim names, serial numbers, and claimant names and addresses.

SEP - 9 2013

(Continued on page 2)

United States Department of the Interior Bureau of Land Junagement

LANDS/RECREATION & PLANNING ONE N CENTRAL AVE PHOENIX, AZ 85004 -2203

Phone: 602-417-9200

Receipt

No:

2875729

Transaction #: 2961794
Date of Transaction: 09/05/2013

CUSTOMER:

GREG LACEY
PO BOX 446
EHRENBERG,AZ 85334-0446 US

LINE #	QTY	DESCRIPTION	REMARKS	UNIT PRICE	TOTAL
1	1.00	LOCATABLE MINERALS / MINING CLAIMS-NOT NEW- UNADJUD,ONE AUTH NO. ONLY / MINING CLAIM MONEY RECEIVED CASES: AMC357879/\$280.00	MAINT 2014/2	- n/a -	280.00
			TOTA	L:	\$280.00

	PAYMENT INFORMATION							
NOTE: Iten	OTE: Items will appear on credit card statement as "Bureau of Land Mgmt CO".							
1	AMOUNT:	280.00	POSTMARKED:	N/A				
	TYPE:	CREDIT CARD	RECEIVED:	08/30/2013				
		LACEY, GREG PO BOX 446 EHRENBERG AZ 85334-0446 US						
	CARD NO:	XXXXXXXXXXXX8695	AUTH CODE:	07205Z				
	NAME ON CARD:	GREG LACEY						
	EXPIRES:	03/2015						
	SIGNATURE:							

REMARKS	
ALDIVII MAND	

This receipt was generated by the automated BLM Collections and Billing System and is a paper representation of a portion of the official electronic record contained therein.

Form 3830-2 (January 2004)

UNITED STATES DEPARTMENT OF THE INTERIOR BUREAU OF LAND MANAGEMENT

MAINTENANCE FEE WAIVER CERTIFICATION



Amc 357879

FORM APPROVED OMB NO. 1004-0114 Expires: December 31, 2006

SEE INSTRUCTIONS ON REVERSE

1. This small miner waiver is filed for the assessment year beginning at noon on September 1, 2013 and ending at noon on September 1, 2013

2. The undersigned and all related parties owned ten or fewer mining claims, mill, or tunnel sites located and maintained on Federal lands in the United States of America on September 1, 2012.

3. The undersigned have performed the assessment work required by law for each mining claim listed prior to filing this waiver and understand that by filing this form; an affidavit of assessment work must be recorded by the December 30th following the filing of this waiver.

4. The undersigned understand that if the assessment work obligation has not yet come due under 30 U.S.C. 28 (for those claims in their first assessment year only); a notice of intent to hold reciting this condition must be recorded by the December 30th following the filing of this waiver.

5. The undersigned understand that mill and tunnel sites may also be listed upon this waiver and be waived from payment of the maintenance fee; and that a notice of intent to hold for these sites is required to be recorded by the December 30th immediately following the filing of this waiver.

6. The undersigned understand and acknowledge that pursuant to 43 U.S.C. 1212 and 18 U.S.C. 1001; the filing or recording of a false, fictitious, or fraudulent document with the Bureau of Land Management may result in a fine of up to \$250,000, a prison term not to exceed five years, or both.

7. The mining claims, mill or tunnel sites for which this waiver from payment of the maintenance fees is requested are:

CLAIM OR SITE NAME				BLM RECORDATION SERIAL NUMBER		
1. John h	IBYNE		✓	3578	80	
2. RAINMO	AKER			357 879		
3.						
4.						
5.					MAR 26 20	
6.		Control of the Contro			11 110 (11	
7.					- "486"	
8.		The state of the s				
9.	•				- Intered	
10.					- NOT TI	
The owner(s) (claimants) of the al	bove mining claims a	nd sites are:	$ \mathcal{M}$		ORIGINA	
GREG LA	CEY	✓	Dro	(XA	STATEMENT CO.	
10 BOX 4	ame - Please Print)	and the state of t		(Owner's Signature)		
EHRENDERG (Street	or P.O. Box)	85334	1			
(City)	(State)	(Zip Code)				
					1	
(Owner's Na	me - Please Print)			(Owner's Signature)	- 14 - 24	
				(Owner o Digitature)	() pu	
(Street	or P.O. Box)			× 25	A	
(City)	(State)	(Zip Code)		ס ב		
				w.		
(Owner's Nat	ne - Please Print)	The besides the contract of th		(0 1 8)		
(0.1110.1110.1110.1110.1110.1110.1110.1	no mousommit)			(Owner's Signature)		
(Street o	or P.O. Box)		"496" Not o	- ORIGINAL		
(City)	(State)	(Zip Code)	ENICKEDI	NTO COMPUTE	R	
(Continued on page 2)			MAR 26 2013			

03-20-2013 09:02 AM Recording Fee \$15.00 Box EHREN bord 85334 AT Check here is this is a change of address Telephone: E-mail address: The real vain mulieted Gmail, Com AFFIDAVIT OF PERFORMANCE OF ANNUAL WORK 1. State of Arizona, County of BLM 2. I (Name) Date Stamp 3. Reside at (Address) County State AZZip 85324 being duly sworn, depose and say that I am a citizen of the United States, more than eighteen years of age, and that all of the facts set forth in this affidavit, subject to the provisions and penalties of 18 U.S.C. 1001 pertaining to the filing of false, fictitious, or fraudulent statements with the United States, are true and correct according to the best of my knowledge, information and belief. 4. Owner's name and address (If not shown in Items 1-3 above). OVERBUIDEN RAMEVAL 5. That I am personally acquainted with the mining claim(s). The work and improvements were made by and at the expense of the owner(s) of said claim(s). Said contiguous group of claims, listed on this document, are situated in the (optional) Mining District; County, Arizona. **AMC** Line COUNTY RECORDER CLAIM/SITE NAME NUMBER No. DATA (If available) TWP **RNG** SEC 357880 JOHN WAYNE 1 DARKOR 2 N 351879 2 RAINMAKEN ARKEr AZ 2/1 3 ENTERED INTO COMPUTER MAR 26 2013 to 5

2013-01249

Requested Great Lacey

R, RECORDER OFFICIAL RECORDS OF LA PAZ COUNTY, AZ

> Form: MCF108 Revised Jan. 2006 Page 1 of 2

Page 1 of

When Recorded Return Document to:

AFFIDAVIT OF PERFORMANC ANNUAL WORK - page 2

			BLM Date Stamp		IN WAY 25 P
					<u> </u>
7					
8					
9					
10					
		provements performed were:			
		0			
9. Date	od: <u>3 - 201</u>	Signature:	Letres		
		NORN TO before me, a Notary		day of	20
Ву:					
Notary	Public		Service of the servic	•	
My Con	nmission Expires	3			
Arizona	u of Land Manag a State Office z blm.gov	gement	No. of Claims: Check No.: M.O. Receipt No.: 276 3	x \$10 = \$ Init. 4	20.00
			For BLM Use Only		

Form: MCF108 Revised Jan. 2006 Page 2 of 2

This form is available from the Arizona Department of Mines & Mineral Resources and may be reproduced.

NOTICE OF INTENTION TO HOLD MINING CLAIMS/SITES When Recorded Return Document to: GREG LACEY PO Box 446 EHREN Berg AZ 95334	BLM Date Stamp	W. WEIGH	11 Na 25	RECEIN
Check here if this is a change of address. Telephone: 72859459 E-mail Address The real rain maker & & MA			D 3: 03	3
(We) intend to hold the claims(s) and/or site(s) listed below for the cale ile a Notice of Intent to Hold in the county where the claim (s) is located Reason for filing a Notice of Intent to Hold instead of an assessment wo Maintenance fee was paid to maintain claim(s) during this assessment will or tunnel sites. Claim(s) was located during the current assessment year. BLM has deferred assessment work (attach copy of decision granting deferment including date petition was filed.)	endar year 20 l. rk filing (check lent year.	one):		

Line No.	AMC NUMBER	CLAIM/SITE NAME	COUNTY RECORDER DATA (If available)	TWP	RNG	SEC	7
1	357880	JOHN WAYNE	PARKEY AZ	Uil	2		1
2	357879	RAIN MAKER	PARKOV AT	7//	LN	25	-
3	ENTERE	DINTO COMPLITE	B	40	210	740	2
4		PB MAR 26 2013					
5							
6							
7							
8	1 2						
9							
10							

Not processed. No money received. Document not necessary. AT

Form: MCF110 Revised Jan.2006 Page 1 of 2

NOTICE OF	INTENTION '	TO HOLD	MINING	CLAIMS/SITE:	>
page 2					

BLM Date Stamp	Co FFI SI SI SI SI SI SI SI SI SI SI SI SI SI	#B MA 25 P 3	USAISOSS,
	지년 시 : 20 : 20 : 20 :		

1. State of Arizona, County of LA PAZ 2. I (Name) GRES LEEY 3. Reside at (Address) County GRES County GRES County GRES Say that I am a citizen of the United States, more than notice, subject to the provisions and penalties of 18 U. statements with the United States, are true and correct 4. Owner's name and address (If not shown in Items 15. Dated: Signature:	tate AZ Zip 8535 being duly sworn, depose and eighteen years of age, that all of the facts set forth in this S.C. 1001 pertaining to the filing of false, fictitious, or fraudulent traccording to the best of my knowledge, information and belief.
5. Dated: / Signature:	
	No. of Claims: x \$10 =
Bureau of Land Management	Check No: Init
Arizona State Office	Receipt No.:
www.az.blm.gov	For BLM Use Only

Form: MCF110 Revised Jan. 2006 Page 2 of 2 GREG LACEV POBOX 446 EHRENBERG AZ 85334



STATE Office of BLM
STATE OFFICE OF BLM
1 NORTH CENTRAL AVE Bax 555 PHOENIX AZ 85004

ATTN: CLAIM Retters

GREG LACEV POBOX 446 EHRENBERG AZ 85334



STATE office of BLM

STATE office of BLM

BOX 555

PHOENIX AZ 85004

ATTN: CLAIM ReTENTAL

DEPARTMENT OF THE INTERIOR **BUREAU OF LAND MANAGEMENT** MINING CLAIMS (LIVE) Serial Register Page

Run Date/Time: 05/28/2013 07:49 AM

01 05-10-1872;017STAT0091;30USC26,28,34 Case Type 384101: LODE CLAIM

Claim Name: RAINMAKER

Total Acres 20.660

Page 1 of 2 Serial Number AMC357879

Lead File Number AMC357879

Commodity:

Name & Address

LACEY GREG

Case Disposition: ACTIVE

Required Maintenance Fee:

\$140.00

PO BOX 446

Int Rel EHRENBERG, AZ 85334-0446 CLAIMANT

Mer Twp Rnq Sec Quad 14 0040N 0210W 025 SW Quadrant District/Field Office County YUMA FO

Act Date	Code	Action	Action Remarks	Receipt Number
05/02/2003	403	LOCATION DATE		
05/07/2003	395	RECORDATION NOTICE RECD	\$25.00;1	676087
03/25/2013	480	EVID OF ASSMT FILED	2013	2762913
04/10/2012	483	SMALL MINER CERT FILED	2013	
04/10/2012	480	EVID OF ASSMT FILED	2012	2548132
04/04/2011	483	SMALL MINER CERT FILED	2012	
04/04/2011	480	EVID OF ASSMT FILED	2011	2320279
05/19/2010	483	SMALL MINER CERT FILED	2011	
05/19/2010	480	EVID OF ASSMT FILED	2010	2137650
05/22/2009	483	SMALL MINER CERT FILED	2010	
05/22/2009	480	EVID OF ASSMT FILED	2009	1926566
02/19/2008	483	SMALL MINER CERT FILED	2009	
02/19/2008	480	EVID OF ASSMT FILED	2008	1655962
08/08/2007	483	SMALL MINER CERT FILED	2008	
08/08/2007	480	EVID OF ASSMT FILED	2007	1539420
03/16/2006	483	SMALL MINER CERT FILED	2007	
03/16/2006	480	EVID OF ASSMT FILED	2006	1252798
07/21/2005	483	SMALL MINER CERT FILED	2006	
07/21/2005	480	EVID OF ASSMT FILED	2005	1114335
07/01/2004	483	SMALL MINER CERT FILED	2005	
07/01/2004	480	EVID OF ASSMT FILED	2004	904296
06/09/2003	483	SMALL MINER CERT FILED	2004	
06/09/2003	480	EVID OF ASSMT FILED	2003	693746
05/07/2003	484	LOCATION YEAR / MAINTENANCE	2003	676087
03/25/2013	486	UNACCEPTABLE WAIVER	2014	
06/13/2003	669	LAND STATUS CHECKED		
05/07/2003	501	ACCT ADV IN LEAD FILE	AMC357879-357880;	

NO WARRANTY IS MADE BY BLM FOR USE OF THE DATA FOR PURPOSES NOT INTENDED BY BLM

DEPARTMENT OF THE INTERIOR BUREAU OF LAND MANAGEMENT MINING CLAIMS (LIVE) Serial Register Page

Run Date/Time: 05/28/2013 07:49 AM

Page 2 of 2

Line Nr Remarks

NO WARRANTY IS MADE BY BLM FOR USE OF THE DATA FOR PURPOSES NOT INTENDED BY BLM

DEPARTMENT OF THE INTERIOR **BUREAU OF LAND MANAGEMENT** MINING CLAIMS

Run Date/Time: 05/28/2013 07:47 AM 01 05-10-1872;017STAT0091;30USC26,28,34

(LIVE) Serial Register Page

Total Acres 20,660 Serial Number

AMC357880

AMC357879

Lead File Number

Run Date/Time: 05/28/2013 07:47 AM Page 1 of 2

DEPARTMENT OF THE INTERIOR BUREAU OF LAND MANAGEMENT MINING CLAIMS (LIVE) Serial Register Page

Page 2 of 2

Line Nr Remarks

Case Type 384101: LODE CLAIM

Claim Name: JOHN WAYNE Commodity:

Case Disposition: ACTIVE

Required Maintenance Fee:

\$140.00

Name & Address Int Rel LACEY GREG PO BOX 446 EHRENBERG, AZ 85334-0446 CLAIMANT

Quadrant Mer Twp Rng Sec District/Field Office County 14 0040N 0210W 025 SW YUMA FO

Act Date	Code	Action	Action Remarks	Receipt Number
05/02/2003	403	LOCATION DATE		
05/07/2003	395	RECORDATION NOTICE RECD	\$25.00;1	676087
03/25/2013	480	EVID OF ASSMT FILED	2013	2762913
04/10/2012	483	SMALL MINER CERT FILED	2013	
04/10/2012	480	EVID OF ASSMT FILED	2012	2548132
04/04/2011	483	SMALL MINER CERT FILED	2012	
04/04/2011	480	EVID OF ASSMT FILED	2011	2320279
05/19/2010	483	SMALL MINER CERT FILED	2011	
05/19/2010	480	EVID OF ASSMT FILED	2010	2137650
05/22/2009	483	SMALL MINER CERT FILED	2010	
05/22/2009	480	EVID OF ASSMT FILED	2009	1926566
02/19/2008	483	SMALL MINER CERT FILED	2009	
02/19/2008	480	EVID OF ASSMT FILED	2008	1655962
08/08/2007	483	SMALL MINER CERT FILED	2008	
08/08/2007	480	EVID OF ASSMT FILED	2007	1539420
03/16/2006	483	SMALL MINER CERT FILED	2007	
03/16/2006	480	EVID OF ASSMT FILED	2006	1249389
07/21/2005	483	SMALL MINER CERT FILED	2006	
07/21/2005	480	EVID OF ASSMT FILED	2005	1114335
07/01/2004	483	SMALL MINER CERT FILED	2005	
07/01/2004	480	EVID OF ASSMT FILED	2004	904296
06/09/2003	483	SMALL MINER CERT FILED	2004	
06/09/2003	480	EVID OF ASSMT FILED	2003	693746
05/07/2003	484	LOCATION YEAR / MAINTENANCE	2003	676087
03/25/2013	486	UNACCEPTABLE WAIVER	2014	
06/13/2003	669	LAND STATUS CHECKED		
05/07/2003	501	ACCT ADV IN LEAD FILE	AMC357879-357880;	

NO WARRANTY IS MADE BY BLM FOR USE OF THE DATA FOR PURPOSES NOT INTENDED BY BLM

NO WARRANTY IS MADE BY BLM FOR USE OF THE DATA FOR PURPOSES NOT INTENDED BY BLM

United States Department of the Interior Bureau of Land Management

Receipt

LANDS/RECREATION & PLANNING ONE N CENTRAL AVE PHOENIX, AZ 85004 -2203 Phone: 602-417-9200

No:

2762913

Transaction #: 2846867
Date of Transaction: 03/26/2013

CUSTOMER: MAR 2 6 2013
GREG LACEY
PO BOX 446
EHRENBERG,AZ 85334-0446 US

LINE #	QTY	DESCRIPTION	REMARKS	UNIT PRICE	TOTAL
1	1.00	LOCATABLE MINERALS / MINING CLAIMS-NOT NEW-UNADJUD,ONE AUTH NO. ONLY / MINING CLAIM MONEY RECEIVED CASES: AMC357880/\$20.00	MAINT FEE WAIVER (2) 2014 / POL (2) 2013 / NOI (2) 2013	- n/a -	20.00
NOI	- Not	PROCESSED: NO MONEY REL'D FOR NOI'S	TOTA	L:	\$20.00

	PAYMENT INFORMATION							
1	AMOUNT:	20.00	POSTMARKED:	03/22/2013				
	TYPE:	CHECK	RECEIVED:	03/25/2013				
4	CHECK NO:	50938107096						
	NAME:	LACEY, GREG						
		PO BOX 446 EHRENBERG AZ 85334-0446 US						

REMARKS	

This receipt was generated by the automated BLM Collections and Billing System and is a paper representation of a portion of the official electronic record contained therein.

Form 3830-2 (January 2004)

UNITED STATES DEPARTMENT OF THE INTERIOR BUREAU OF LAND MANAGEMENT

MAINTENANCE FEE WAIVER CERTIFICATION

AH.

FORM APPROVED OMB NO. 1004-0114 Expires: December 31, 2006

AMC 357879

SEE INSTRUCTIONS ON REVERSE

- 1. This small miner waiver is filed for the assessment year beginning at noon on September 1, 2011 and ending at noon on September 1, 2015
- 2. The undersigned and all related parties owned ten or fewer mining claims, mill, or tunnel sites located and maintained on Federal lands in the United States of America on September 1, 29/2-
- 3. The undersigned have performed the assessment work required by law for each mining claim listed prior to filing this waiver and understand that by filing this form; an affidavit of assessment work must be recorded by the December 30th following the filing of this waiver.
- 4. The undersigned understand that if the assessment work obligation has not yet come due under 30 U.S.C. 28 (for those claims in their first assessment year only); a notice of intent to hold reciting this condition must be recorded by the December 30th following the filing of this waiver.
- 5. The undersigned understand that mill and tunnel sites may also be listed upon this waiver and be waived from payment of the maintenance fee; and that a notice of intent to hold for these sites is required to be recorded by the December 30th immediately following the filing of this waiver.
- 6. The undersigned understand and acknowledge that pursuant to 43 U.S.C. 1212 and 18 U.S.C. 1001; the filing or recording of a false, fictitious, or fraudulent document with the Bureau of Land Management may result in a fine of up to \$250,000, a prison term not to exceed five years, or both.
- 7. The mining claims, mill or tunnel sites for which this waiver from payment of the maintenance fees is requested are:

CLAIM OR SIT	E NAME		BLM RECORDATION	SERIA	L NUMBER
1. JOHN WAYNE			357880		
2. RAIN MAKER			357879		
3.			2011		
4.					
5.					
6.				-	
7.					
8.					
9.					
10.		-			
The owner(s) (claimants) of the above mining claims	and sites are:	1/			
GREG LACEY	√	A/1	12		
Owner's Name - Please Print)			(Owner's Signature)	•	
FHRENDECC (Street or P.O. Box)	85334	12	/		
(City) (State)	(Zip Code)		[2]	3	
Control	Arrest to the latest to the la	A A II II II I I I I I I I I I I I I I		7	<u></u>
(Owner's Name - Please Print)	NTERED INTO	COMPUT		33	
(* mai a riamo i reaso i rint)	APR 23 2012 QB		(Owner's Signature)	0	
(Street or P.O. Box)					39
(City) (State)	(Zip Code)			15	3
(Owner's Name - Please Print)			(Owner's Signature)		
			(Simol o orginicalo)		
(Street or P.O. Box)					
(City) (State)	(Zip Code)				
(Continued on page 2)			,		

SHELLY D BAKER, RECORDER When Recorded Return Document to: OFFICIAL RECORDS OF LA PAZ COUNTY, AZ 03-21-2012 04:22 PM Recording Fee \$15.00 Check here is this is a change of address. Telephone: 760 E-mail address: AFFIDAVIT OF PERFORMANCE OF ANNUAL WORK 1. State of Arizona, County of BLM Date Stamp Sourdough PD 3. Reside at (Address) County LA State AZ Zip 5339 being duly sworn, depose and say that I am a citizen of the United States, more than eighteen years of age, and that all of the facts set forth in this affidavit, subject to the provisions and penalties of 18 U.S.C. 1001 pertaining to the filing of false, fictitious, or fraudulent statements with the United States, are true and correct according to the best of my knowledge, information and belief.

4. Owner's name and address (If not shown in Items 1-3 above). REMOVAL 5. That I am personally acquainted with the mining claim(s). The work and improvements were made by and at the expense of the owner(s) of said claim(s). Said contiguous group of claims, listed on this document, are situated in the (optional) Mining District; County, Arizona. ---COUNTY RECORDER AMC TWP CLAIM/SITE NAME Line RNG SEC NUMBER DATA (If available) No. PARKER AZ 21 357880 John WAYne 1 PARKET 357879 2 3 APR 23 2012

5

Form: MCF108 Revised Jan. 2006 Page 1 of 2

O REC#19.00

2012-Page 1 of

Requested By: Gras Lacy

AFFIDAVIT OF PERFORMANCE OF ANNUAL WORK - page 2

	BLM Date Stamp	PROBLEM ANDOHA
7		
8		
9		
10		
upon said claim(s) or upon one or more of a contiguous a contiguous group of claims for the benefit of all, not 7. That the following persons were employed to perfor (IRC LACK) 8. That the work and improvements performed were: 9. Dated: 3/19 Signature: 9.	The work and improvements Overbunden Over	Mo VX
By:	Public, this / 7 day	of March 20 12
	W Col	"OFFICIAL SEAL" WILLIAM W. COLE Notary Public State of Arizona La Paz County My Comm. Expires August 6, 2013
Bureau of Land Management Arizona State Office www.az.blm.gov	No. of Claims: 2 Check No.: 10 I I Receipt No.: 25481 For BLM Use Only	x \$10 = 20.00 nit. 23

Form: MCF108 Revised Jan. 2006 Page 2 of 2 GREGLACEY +
POBOX 446
EHRENBERG AZ
85334

PHOENIX AZ 850

CO APR 12 PM ST



Bureau of Land Management RECEIVED

ARIZ STATE office

One north Central Ave

PHOENIX, AZ

85004

8500484427

United States Department of the Interior Bureau of Land Management

Receipt

LANDS/RECREATION & PLANNING ONE N CENTRAL AVE PHOENIX, AZ 85004 -2203 Phone: 602-417-9200

No:

2548132

Transaction #: 2626925
Date of Transaction: 04/11/2012

CUSTOMER: APR 23 2912 &

GREG LACEY
PO BOX 446
EHRENBERG,AZ 85334-0446 US

LINE #	QTY	DESCRIPTION	REMARKS	UNIT PRICE	TOTAL
1	1.00		POL (2) 2012 / MAINT WAIVER (2) 2013	- n/a -	20.00
TOTAL:					\$20.00

		PAYMENT INFORMATION		· · · · · · · · · · · · · · · · · · ·
1	AMOUNT:	20.00	POSTMARKED:	04/09/2012
	TYPE:	CHECK	RECEIVED:	04/11/2012
	CHECK NO:	50678127505		
	11	LACEY, GREG PO BOX 446 EHRENBERG AZ 85334-0446 US		

REMARKS	

This receipt was generated by the automated BLM Collections and Billing System and is a paper representation of a portion of the official electronic record contained therein.



Form 3830-2 (January 2004)

UNITED STATES DEPARTMENT OF THE INTERIOR BUREAU OF LAND MANAGEMENT

AMP

AMC 357879

FORM APPROVED OMB NO. 1004-0114 Expires: December 31, 2006

MAINTENANCE FEE WAIVER CERTIFICATION

SEE INSTRUCTIONS ON REVERSE

- 1. This small miner waiver is filed for the assessment year beginning at noon on September 1, 10 and ending at noon on September 1, 11
- 2. The undersigned and all related parties owned ten or fewer mining claims, mill, or tunnel sites located and maintained on Federal lands in the United States of America on September 1,
- 3. The undersigned have performed the assessment work required by law for each mining claim listed prior to filing this waiver and understand that by filing this form; an affidavit of assessment work must be recorded by the December 30th following the filing of this waiver.
- 4. The undersigned understand that if the assessment work obligation has not yet come due under 30 U.S.C. 28 (for those claims in their first assessment year only); a notice of intent to hold reciting this condition must be recorded by the December 30th following the filing of this waiver.
- 5. The undersigned understand that mill and tunnel sites may also be listed upon this waiver and be waived from payment of the maintenance fee; and that a notice of intent to hold for these sites is required to be recorded by the December 30th immediately following the filing of this waiver.
- 6. The undersigned understand and acknowledge that pursuant to 43 U.S.C. 1212 and 18 U.S.C. 1001; the filing or recording of a false, fictitious, or fraudulent document with the Bureau of Land Management may result in a fine of up to \$250,000, a prison term not to exceed five years, or both.
- 7. The mining claims, mill or tunnel sites for which this waiver from payment of the maintenance fees is requested are:

	CLAIM OR SIT	E NAME		BLM RECORDATION SERIAL NUMBER
1. John Ways	le		1	357880
2. RAIN MARK	R			357879
3.				337877
4.				
5.	W. () () () () () () () () () (
6.				
7.				
8.				
9.				
10.				
The owner(s) (claimants) of the	ne above mining claims a	and sites are:		
GREG LACE		and briefs the.		
(Owner	s Name - Please Print)	<u>V</u>	- X X	(O
PO BOX	446			(Owner's Signature)
FHRENDERG (St	reet or P.O. Box)	85334		
(City)	(State)			
(City)	(State)	(Zip Code)		
(Oumer's	Name - Please Print)			
(Owners	s Name - Flease Filmt)			(Owner's Signature)
(Str	reet or P.O. Box)			
(City)	(State)	(Zip Code)		
,				
		ANOZIA	PHOENIX, A	
(Owner's	Name - Please Print)			(Owner's Signature)
(Stro	eet or P.O. Box)		µ- ЯЧА 110S	
(City)	(State)	(Zip Code)	TATS SA MJU	
(Continued on page 2)		455, 55%	BECEIV	ENTERED INTO COMPUTE
				APR 12 2011 PG

GREG LACEY + PO BOX 446 EHRENBERG AZ 85334 CHARACTER OF TOTAL II MAR GIFW GO L BUREAU Of LAND MANAGEMENT E ARIZ STATE OFFICE One north Central AVE. EPHORNIX AZ 85004-4427 CLAIM RENEWAR

GREG LACEY + PO BOX 446
EHRENberg AZ 85334



BUREAU OF LAND MANAGEMENT

E ARIZ STATE OFFICE

ONE NORTH CENTRAL AVE.

Suite 800

THORNIX AZ

85004-4427

CLAIM RENEWAL

11...1..1.1...11....11...1...1...1...1...111...111...11...11...1

, \	when Re	, corded Return	Document to:		rase Regu SHFI	1 1	26± GREG L FRECO RDS OF	STORE PROPERTY.	DUNTY, A7	
!	GREC EHR	Nherg	1 Po Box 4 AL 85334	46 -			TU AN	kecordin:	≀ Fec \$19.	.0
•		e: <u>760 8</u>	is a change of addres	- ss. 						
(CLAIM	Renewal								-
	AFFIDAV	IT OF PERFO	RMANCE OF ANNU	IAL WORK				2	2	7
:	2. I (Nam	e) GREG	inty of LA PA LACEY 48792		ss:	BLM Date Stamp		JENIX, ARIZONA	CEIVED	
	State A eighteen U.S.C. 10 correct ac 4. Owner	Zzip 8533 years of age, a 001 pertaining ccording to the 's name and a	being duly swand that all of the facto the filing of false, to best of my knowledderess (If not shown	orn, depose and ts set forth in thi actitious, or fraud ge, information a	d say that I am is affidavit, sub dulent stateme and belief,	ject to the p	rovisior	ted States,	more than	
	5. That I expense	am personally of the owner(s	acquainted with the a) of said claim(s). Sa (optional) Mining [id contiguous gr	The work and oup of claims,	listed on th	is docur	e made by ment, are s , Arizona.	and at the ituated in t	тe
0.00 + 2	Line No.	AMC NUMBER	CLAIM/SITE NA		ITY RECORDE (If available)	R	TWP	RNG	SEC	
	1	357880	JOHN WAY	WE PAR	Ker AZ	4	IN	2 W	25	
	2	357879	JOHN WAY	e PAL	KER AZ KPR AZ	4	i N	21 W	5/W 1	5
	3		ENTEDE						//	

J. Lacly

5

6

NO. OF CLAIMS

AMOUNT

RECEIPT NO.

1NIT.

AMOUNT

AMO

Form: MCF108 Revised Jan. 2006 Page 1 of 2

** BLM-ASO**

United States Department of the Interior Bureau of Land Management

LANDS/RECREATION & PLANNING ONE N CENTRAL AVE PHOENIX, AZ 85004 -2203 Phone: Receipt

No:

2320279

Transaction #: 2393820
Date of Transaction: 04/04/2011

CUSTOMER: APR 12 2011 PB

GREG LACEY
PO BOX 446
EHRENBERG, AZ 85334-0446 US

LINE #	QTY	DESCRIPTION	REMARKS	UNIT PRICE	TOTAL
1	1.00	LOCATABLE MINERALS / MINING CLAIMS-NOT NEW- UNADJUD,ONE AUTH NO. ONLY / MINING CLAIM MONEY RECEIVED CASES: AMC357879/\$20.00	POL 2011/2 WAV	- n/a -	20.00
	TOTAL:				

		PAYMENT INFORMATION		
1	AMOUNT:	20.00	POSTMARKED:	03/31/2011
	TYPE:	CHECK	RECEIVED:	04/04/2011
	CHECK NO:	50580419984		
		LACEY, GREG PO BOX 446 EHRENBERG AZ 85334-0446 US		

REMARKS	
KEWIAKKS	

This receipt was generated by the automated BLM Collections and Billing System and is a paper representation of a portion of the official electronic record contained therein.

Page 1 of 1
Requested By: GREG LACEY
SHELLY D BAKER, RECORDER
OFFICIAL RECORDS OF LA PAZ COUNTY, AZ

Telephone: E-mail addr AFFIDAVIT 1. State of A 2. I (Name) 3. Reside at City EH State A 2 eighteen ye U.S.C. 1006 correct according to the according t	TENEWA OF PERFO Arizona, Cou GROG t (Address) Tars of age, at pertaining to the pertaining to the	nty of LA PAGE LACEY 48 792 SO	IN PHZ pose and say that orth in this affidate	III. Subject to	en of the Ur	ons and pena	> FIGURE THAT
1. State of A 2. I (Name) 3. Reside a City EH City EH City EState A City Estate A City Correct according to the correct a	Arizona, Cou (JRO) t (Address) Zip 853 ars of age, at pertaining to the	nty of LA PAGE OF ANNUAL WINTER OF ANNUA	IN PHZ pose and say that orth in this affidate	Date Stam	en of the Ur	ARIZO ANA PRIZO PARIZO	> FIGURE THAT
1. State of A 2. I (Name) 3. Reside a City EH State A L Eighteen ye J.S.C. 1001 correct according	Arizona, Cou (JPO) t (Address) Zip <u>853</u> ars of age, at pertaining to	nty of LA PAR LACEY 48 792 So County Land that all of the facts set for the filing of false, fictitious	IN PHZ pose and say that orth in this affidate	Date Stam	en of the Ur	ARIZO ANA PRIZO PARIZO	> FIGURE THAT
State A 2 2 2 2 2 2 2 2 2 2 2 2 2 2 2 2 2 2	Zip <u>853</u> ears of age, a pertaining to ording to the	being duly sworn, de and that all of the facts set fo to the filing of false, fictitious	pose and say tha	III. Subject to	the provisio	ARIZO ANA PRIZO PARIZO	> FIGURE THAT
. Owner's	name and ac	best of my knowledge, into	rmation and belie	fl)	h the United	d States, are	e true and
5. That I amexpense of	<i>NOVRÓ</i> n personally a	Idress (If not shown in Item OEN COMBO acquainted with the mining of said claim(s). Said conti	claim(s). The wo	k and improv	rements we	re made by iment, are s	and at the
		_ (optional) Mining District;			County	y, Arizona.	
Line No.	AMC NUMBER	CLAIM/SITE NAME	COUNTY REC		TWP	RNG	SEC
1 3	57880	John Waywe	PARKER	82	4N	2W	25
2 3	57879	BAINMAKER	PARKER	RZ	4N	21W	1405
3					-		
4		• • • • • • • • • • • • • • • • • • • •			-		
5					-		
6	1	$ \Lambda$					<u></u>
Gr	es (Laray		19-10 ENTERE		Form: MC Revised Jan. Page 1	2006

2019 CLAIM FORMS

United States Department of the Interior Bureau of Land Management

Receipt

LANDS/RECREATION & PLANNING ONE N CENTRAL AVE PHOENIX, AZ 85004 -2203

No:

2137650

Phone:

Transaction #: 2206342

Date of Transaction: 05/19/2010

CUSTOMER: GREG LACEY

PO BOX 446

EHRENBERG,AZ 85334-0446 US

LINE #	QTY	DESCRIPTION	REMARKS	UNIT PRICE	TOTAL
1	1.00	LOCATABLE MINERALS / MINING CLAIMS-NOT NEW-UNADJUD,ONE AUTH NO. ONLY / MINING CLAIM MONEY RECEIVED CASES: AMC357880/\$20.00	WAIVER/POL- 2	- n/a -	20.00
TOTAL:					


		PAYMENT INFORMATION			
1	AMOUNT:	20.00	POSTMARKED:	05/14/2010	
	TYPE:	CHECK	RECEIVED:	05/19/2010	
	CHECK NO:	: 50456184704			
		LACEY, GREG PO BOX 446 EHRENBERG AZ 85334-0446 US			

REMARKS	
KEIVIAKKS	

This receipt was generated by the automated BLM Collections and Billing System and is a paper representation of a portion of the official electronic record contained therein.

Form 3830-2 (January 2004)

UNITED STATES DEPARTMENT OF THE INTERIOR BUREAU OF LAND MANAGEMENT



FORM APPROVED OMB NO. 1004-0114 Expires: December 31, 2006

MAINTENANCE FEE WAIVER CERTIFICATION

SEE INSTRUCTIONS ON REVERSE

1. This small miner waiver is filed for the assessment year beginning at noon on September 1, 2010 and ending at noon on September 12010.

2. The undersigned and all related parties owned ten or fewer mining claims, mill, or tunnel sites located and maintained on Federal lands in the United States of America on September 1,

10

3. The undersigned have performed the assessment work required by law for each mining claim listed prior to filing this waiver and understand that by filing this form; an affidavit of assessment work must be recorded by the December 30th following the filing of this waiver.

4. The undersigned understand that if the assessment work obligation has not yet come due under 30 U.S.C. 28 (for those claims in their first assessment year only); a notice of intent to hold reciting this condition **must** be recorded by the December 30th following the filing of this waiver.

5. The undersigned understand that mill and tunnel sites may also be listed upon this waiver and be waived from payment of the maintenance fee; and that a notice of intent to hold for these sites is required to be recorded by the December 30th immediately following the filing of this waiver.

6. The undersigned understand and acknowledge that pursuant to 43 U.S.C. 1212 and 18 U.S.C. 1001; the filing or recording of a false, fictitious, or fraudulent document with the Bureau of Land Management may result in a fine of up to \$250,000, a prison term not to exceed five years, or both.

7. The mining claims, mill or tunnel sites for which this waiver from payment of the maintenance fees is requested are:

	CLAIM OR SI	TE NAME	BLM RECORDATION SERIAL NUMBER
1. JOHN	(e) AYNE		357 880
2. ZAIN	MASE	r	357 879
3.			
4.			
5.			
6.			BL.h 20
7.			0 0
8.			MAY. S
9.	·	-	A A
10.			R D MM
The owner(s) (claimants) of	the above mining claims	and sites are:	aD . / 6 00 11
(7KEG	LACEY	<i>Y</i>	D D D D
PO BOX	r's Name - Please Print)		(Owner's Signature)
EHRENberg	Street or P.O. Box)	85334	ENTERED INTO COMPUTER
(City)	(State)	(Zip Code)	WAT 2 1 2010 PR
(Owne)	r's Name - Please Print)		
(O WHO)	is rume - rease rimity		(Owner's Signature)
(S	treet or P.O. Box)		
(City)	(State)	(Zip Code)	
			··
(Owner	's Name - Please Print)	_	(Owner's Signature)
(St	treet or P.O. Box)		
(City)	(State)	(Zip Code)	
(Continued on page 2)		, , , ,	

(Owner's Name - Please Print)	(Own	er's Signature)	
(Street or P.O. Box)	(City)	(State)	(Zip Code)
(Owner's Name - Please Print)	(Own	er's Signature)	
(Street or P.O. Box)	(City)	(State)	(Zip Code)
(Owner's Name - Please Print)	(Own	er's Signature)	
(Street or P.O. Box)	(City)	(State)	(Zip Code)
(Owner's Name - Please Print)	(Own	er's Signature)	· · · · · · · · · · · · · · · · · · ·
(Street or P.O. Box)	(City)	(State)	(Zip Code)

- This certification is made under the provisions of § 1744 of Title 43 and § 28-28k of Title 30 of the United States Code; and the regulations thereunder (43 CFR Part 3830).
- 2. The claimant(s) must fill in the dates in paragraph 1 for the beginning and ending of the assessment year for which this waiver is sought.
- The claimant(s) must fill in the date in paragraph 2 for the beginning of the assessment year for which this waiver is sought.
- All claim and site names and Bureau of Land Management (BLM) serial numbers must be listed for the mining claims, mill sites, and tunnel sites for which the waiver is sought.
- All owners of the mining claims, mill sites, and tunnel sites and their addresses must be given.
- 6. This waiver form must be signed by all the claimants or their designated agent, in original form. If an agent is designated, a notarized designation of agent, signed by all of the claimants with proper address given, must be submitted with this waiver.
- 7. This form must be filed no later than September 1st for the upcoming assessment year in the BLM State Office where the mining claims or sites are recorded, or the waiver cannot be granted by the BLM. (Example: to obtain a waiver for the assessment year 2000, which begins at noon on September 1, 1999, you must qualify for and file for a waiver no later than September 1, 1999, in the proper BLM State Office).
- 8. For all mining claims which require assessment work, you must record an affidavit of labor on or before the December 30th immediately following the filing of this waiver. For all other mining claims or sites waived, you must record a notice of intent to hold on or before the December 30th immediately following the filing of this waiver.
- 9. Mill and tunnel sites may also be listed upon this waiver and be waived from payment of the maintenance fee. A notice of intent to hold for these sites is required to be filed by the December 30th following the filing of this waiver.

NOTICE/BURDEN HOURS STATEMENT

The Privacy Act of 1974, as amended, and the regulation in 43 CFR 2.48(d) provide that you be furnished the following information in connection with the information required by this certification of waiver from rental fees.

AUTHORITY: 30 U.S.C. 28-28k; 43 U.S.C. 1201, 1457, 1740, and 1744; and 43 CFR 3830.

PRINCIPLE PURPOSE: This information is to be used to verify that the owner(s) (claimants) of a mining claim has complied with 30 U.S.C. 28f and is entitled to perform assessment work in lieu of paying the maintenance fee for the mining claims listed on this form.

ROUTINE USE: (1)Adjudication of the claimant(s) certification of waiver from paying the maintenance fee otherwise required by 30 U.S.C. 28f. (2) Disclosure may be made to appropriate Federal agencies when location is made within the agency's geographic area of responsibility. (3) Information from the record and/or the record will be transferred to the appropriate Federal, State, or local agency, or a member of the public in response to a specific request for pertinent information. (4) Information may also be provided to the Department of Justice or in a proceeding before a court or adjudicative body; or to Federal, State, local or foreign agencies when needed for enforcement of civil or criminal codes or applicable regulations concerning title rights upon the public land.

EFFECT OF NOT PROVIDING INFORMATION: Disclosure of this information is required by 30 U.S.C. 28f and 43 CFR Part 3830 for those qualified claimants wishing to take the small miner waiver allowed. Failure to supply the information required in this form to support the claimants certification of waiver from payment of the otherwise required maintenance fees will result in the waiver being disallowed and the mining claims subject to forfeiture by BLM under 30 U.S.C. 28i.

The Paperwork Reduction Act of 1995 requires us to inform you that:

This information is being collected to allow the BLM to determine if you qualify for a waiver from the payment of \$100 per mining claim or site maintenance fee established in 30 U.S.C. 28f and the implementing regulations at 43 CFR 3830. A response to this request is required in accordance with the statute to obtain your benefit.

BLM would like you to know that you do not have to respond to this, or any other, Federal agency-sponsored information collection unless it displays a currently valid OMB control number.

Public reporting burden for this form is estimated to average 8 minutes (0.133 hours) per response, including time to review instructions, gathering and maintaining data, and completing and reviewing the form. Direct comments regarding this burden estimate, or any other aspect of this form, to the U.S. Department of the Interior, Bureau of Land Management, (1004-0114) Bureau Information Collection Clearance Officer (WO-630), Mail Stop 401 LS, 1849 C St, N.W., Washington, D.C. 20240.

FOR OFFICIAL USE ONLY

Form 3830-2 (January 2004)

UNITED STATES DEPARTMENT OF THE INTERIOR BUREAU OF LAND MANAGEMENT

mo

FORM APPROVED OMB NO. 1004-0114 Expires: December 31, 2006

MAINTENANCE FEE WAIVER CERTIFICATION

SEE INSTRUCTIONS ON REVERSE

1. This small miner waiver is filed for the assessment year beginning at noon on September 1, 22 and ending at noon on September 1, 27.

2. The undersigned and all related parties owned ten or fewer mining claims, mill, or tunnel sites located and maintained on Federal lands in the United States of America on September 1, 05.

3. The undersigned have performed the assessment work **required by law** for each mining claim listed **prior to filing this waiver** and understand that by filing this form; an affidavit of assessment work **must** be recorded by the December 30th following the filing of this waiver.

4. The undersigned understand that if the assessment work obligation has not yet come due under 30 U.S.C. 28 (for those claims in their first assessment year only); a notice of intent to hold reciting this condition **must** be recorded by the December 30th following the filing of this waiver.

5. The undersigned understand that mill and tunnel sites may also be listed upon this waiver and be waived from payment of the maintenance fee; and that a notice of intent to hold for these sites is required to be recorded by the December 30th immediately following the filing of this waiver.

6. The understand and acknowledge that pursuant to 43 U.S.C. 1212 and 18 U.S.C. 1001; the filing or recording of a false, fictitious, or fraudulent document with the Bureau of Land Management may result in a fine of up to \$250,000, a prison term not to exceed five years, or both.

7. The mining claims, mill or tunnel sites for which this waiver from payment of the maintenance fees is requested are:

CLAIM OR SITE NAME			BLM RECORDATION SERIAL NUMBER		
1. JOHN	WAYN	e	AMC	357880	
2. RAIN	MAKER		AMC	357879	
3.					
4.				<u> </u>	
5.					
6.		,	9	N NP	
7.			× ×	0.0	
8.			2	2 1	
9.			2		
10.			9	Ċ	
10 DOX 40	's Name - Please Print's reet or P.O. Box) (State)		(Owner's Sign	nature)	
(Owner'	s Name - Please Print)		(Owner's Sign	nature)	
(St	reet or P.O. Box)				
(City)	(State)	(Zip Code)			
(Owner's	Name - Please Print)		(Owner's Sign	ature)	
(Str	eet or P.O. Box)				
(City)	(State)	(Zip Code)			
(Continued on page 2)					

	• • • • • • • • • • • • • • • • • • • •		
(Owner's Name - Please Print)	(Own	er's Signature)	
(Street or P.O. Box)	(City)	(State)	(Zip Code)
(Owner's Name - Please Print)	(Own	er's Signature)	· · · · · · · · · · · · · · · · · · ·
(Street or P.O. Box)	(City)	(State)	(Zip Code)
(Owner's Name - Please Print)	(Own	er's Signature)	
(Street or P.O. Box)	(City)	(State)	(Zip Code)
(Owner's Name - Please Print)	(Own	er's Signature)	in T
(Street or P.O. Box)	(City)	(State)	(Zip Code)

INSTRUCTIONS

- This certification is made under the provisions of § 1744 of Title 43 and § 28-28k of Title 30 of the United States Code; and the regulations thereunder (43 CFR Part 3830).
- 2. The claimant(s) must fill in the dates in paragraph 1 for the beginning and ending of the assessment year for which this waiver is sought.
- The claimant(s) must fill in the date in paragraph 2 for the beginning of the assessment year for which this waiver is sought.
- All claim and site names and Bureau of Land Management (BLM) serial numbers must be listed for the mining claims, mill sites, and tunnel sites for which the waiver is sought.
- All owners of the mining claims, mill sites, and tunnel sites and their addresses must be given.
- 6. This waiver form must be signed by all the claimants or their designated agent, in original form. If an agent is designated, a notarized designation of agent, signed by all of the claimants with proper address given, must be submitted with this waiver.
- 7. This form must be filed no later than September 1st for the upcoming assessment year in the BLM State Office where the mining claims or sites are recorded, or the waiver cannot be granted by the BLM. (Example: to obtain a waiver for the assessment year 2000, which begins at noon on September 1, 1999, you must qualify for and file for a waiver no later than September 1, 1999, in the proper BLM State Office).
- 8. For all mining claims which require assessment work, you must record an affidavit of labor on or before the December 30th immediately following the filing of this waiver. For all other mining claims or sites waived, you must record a notice of intent to hold on or before the December 30th immediately following the filing of this waiver.
- Mill and tunnel sites may also be listed upon this waiver and be waived from payment of the maintenance fee. A notice of intent to hold for these sites is required to be filed by the December 30th following the filing of this waiver.

NOTICE/BURDEN HOURS STATEMENT

The Privacy Act of 1974, as amended, and the regulation in 43 CFR 2.48(d) provide that you be furnished the following information in connection with the information required by this certification of waiver from rental fees.

AUTHORITY: 30 U.S.C. 28-28k; 43 U.S.C. 1201, 1457, 1740, and 1744; and 43 CFR 3830

PRINCIPLE PURPOSE: This information is to be used to verify that the owner(s) (claimants) of a mining claim has complied with 30 U.S.C. 28f and is entitled to perform assessment work in lieu of paying the maintenance fee for the mining claims listed on this form.

ROUTINE USE: (1)Adjudication of the claimant(s) certification of waiver from paying the maintenance fee otherwise required by 30 U.S.C. 28f. (2) Disclosure may be made to appropriate Federal agencies when location is made within the agency's geographic area of responsibility. (3) Information from the record and/or the record will be transferred to the appropriate Federal, State, or local agency, or a member of the public in response to a specific request for pertinent information. (4) Information may also be provided to the Department of Justice or in a proceeding before a court or adjudicative body; or to Federal, State, local or foreign agencies when needed for enforcement of civil or criminal codes or applicable regulations concerning title rights upon the public land.

EFFECT OF NOT PROVIDING INFORMATION: Disclosure of this information is required by 30 U.S.C. 28f and 43 CFR Part 3830 for those qualified claimants wishing to take the small miner waiver allowed. Failure to supply the information required in this form to support the claimants certification of waiver from payment of the otherwise required maintenance fees will result in the waiver being disallowed and the mining claims subject to forfeiture by BLM under 30 U.S.C. 28i.

The Paperwork Reduction Act of 1995 requires us to inform you that:

This information is being collected to allow the BLM to determine if you qualify for a waiver from the payment of \$100 per mining claim or site maintenance fee established in 30 U.S.C. 28f and the implementing regulations at 43 CFR 3830. A response to this request is required in accordance with the statute to obtain your benefit.

BLM would like you to know that you do not have to respond to this, or any other, Federal agency-sponsored information collection unless it displays a currently valid OMB control number.

Public reporting burden for this form is estimated to average 8 minutes (0.133 hours) per response, including time to review instructions, gathering and maintaining data, and completing and reviewing the form. Direct comments regarding this burden estimate, or any other aspect of this form, to the U.S. Department of the Interior, Bureau of Land Management, (1004-0114) Bureau Information Collection Clearance Officer (WO-630), Mail Stop 401 LS, 1849 C St, N.W., Washington, D.C. 20240.

FOR OFFICIAL USE ONLY

Ch Telepho	one: <u>760</u>	is a change of address.	Reques SHELLY OFFICI 05-05-	ted ByG D BAKER, REC AL RECORDS OF 2009 01:51 PA	peer ; 1 1 1 1 1000 Sec. per pe	UNTY, A Z Fee \$19.00
1. State 2. I (Nar 3. Resid	of Arizona, Counter of Arizona, Counter of Arizona, Counter of Arizona, Counter of Arizona (Arizona) (Ariz	County L	epose and say that I am a forth in this affidavit, subjects, or fraudulent statement ormation and belief.	ect to the provis	ions and pena	alties of 18
5. That I expense	e of the owner(s	acquainted with the mining of said claim(s). Said contact (optional) Mining District; CLAIM/SITE NAME Tohn Waywe Raiwmaker	tiguous group of claims, li	Cour	cument, are si	sec
4						

Form: MCF108 Revised Jan. 2006 Page 1 of 2

AFFIDAVIT OF PERFORMANCE OF ANNUAL WORK - page 2

	BLM Date Stamp	
7		
8		
9		
10		
GREG CACEY 3. That the work and improvements perform	ormed were: OVerbunden	Jemova2
	a	
9. Dated: $5-4-09$ Signature:		
SUBSCRIBED AND SWORN TO before	e me, a Notary Public, this	lay of May 2009
By: Grea Lacy.		Notary Public, State of Arizona La Paz County
Notary Public Dorothy	a. Frene	My Commission Expires April 03, 2011
My Commission Expires <u>Cipal (</u>	3, 2011	
	No. of Claims:	x \$10 =
Bureau of Land Management Arizona State Office	Check No.:	Init
www.az.blm.gov	Receipt No.:	
	For BLM Use Only	l l

Form: MCF108 Revised Jan. 2006 Page 2 of 2

United States Departm of the Interior Bureau of Land Management

BUSINESS & SUPPORT SVCS DIV ONE N CENTRAL AVE SUITE 800 PHOENIX, AZ 85004 -4427

Phone: (602) 417-9200

Receipt

No:

1926566

Transaction #: 1989500

Date of Transaction: 05/22/2009

CUSTOMER: GREG LACEY

PO BOX 446

EHRENBERG,AZ 85334-0446 US

LINE #	QTY	DESCRIPTION	REMARKS	UNIT PRICE	TOTAL
1	1.00	LOCATABLE MINERALS / MINING CLAIMS-NOT NEW- UNADJUD,ONE AUTH NO. ONLY / MINING CLAIM MONEY RECEIVED CASES: AMC357879/\$20.00	POL 2009/2 WAV	- n/a -	20.00
			TOTA	L:	\$20.00

		PAYMENT INFORMATION		
1	AMOUNT:	20.00	POSTMARKED:	05/20/2009
	TYPE:	CHECK	RECEIVED:	05/22/2009
	CHECK NO:	58315010810		
		LACEY, GREG PO BOX 446 EHRENBERG AZ 85334-0446 US		

	REMARKS /	
PHONE NO: 760.899.3890/	wrmg dates on waiver	

This receipt was generated by the automated BLM Collections and Billing System and is a paper representation of a portion of the official electronic record contained therein.

Form 3830-2 (March 2007)

UNITED STATES DEPARTMENT OF THE INTERIOR BUREAU OF LAND MANAGEMENT





FORM APPROVED OMB NO. 1004-0114 Expires: February 28, 2010

AMC 35787

MAINTENANCE FEE WAIVER CERTIFICATION

SEE INSTRUCTIONS ON REVERSE

- 1. This small miner waiver is filed for the assessment year beginning at noon on September 1, 1 and ending at noon on September 2.
- 2. The undersigned and all related parties owned ten or fewer mining claims, mill, or tunnel sites located and maintained on Federal lands in the United States of America on September 1,
- 3. The undersigned have performed the assessment work required by law for each mining claim listed prior to filing this waiver and understand that by filing this form; an affidavit of assessment work must be recorded by the December 30th following the filing of this waiver.
- 4. The undersigned understand that if the assessment work obligation has not yet come due under 30 U.S.C. 28 (for those claims in their first assessment year only); a notice of intent to hold reciting this condition **must** be recorded by the December 30th following the filing of this waiver.
- 5. The undersigned understand that mill and tunnel sites may also be listed upon this waiver and be waived from payment of the maintenance fee; and that a notice of intent to hold for these sites is required to be recorded by the December 30th immediately following the filing of this waiver.
- 6. The undersigned understand and acknowledge that pursuant to 43 U.S.C. 1212 and 18 U.S.C. 1001; the filing or recording of a false, fictitious, or fraudulent document with the Bureau of Land Management may result in a fine of up to \$250,000, a prison term not to exceed five years, or both.
- 7. The mining claims, mill or tunnel sites for which this waiver from payment of the maintenance fees is requested are:

CLAIM OR SITE NAME			BLM RECORDATION SERIAL NUMBER
1. John U	JAYNE		AMC 357880
2. RIAIN WAKER			1/11 357000
3.		_	71110 231819
4.			
5.			
6.			
7.			
8.			
9.			
10.			
	Name - Please Printy	and sites are:	(Owner's Signature)
	<i>φ</i>		
HRINISERG (SU	eet or P.O. Box)	95334	
(City)	(State)	(Zip Code)	
(0	N. D.		
(Owners	Name - Please Print)		(Owner's Signature)
(Stre	eet or P.O. Box)		to the same of the
			PEB RE
(City)	(State)	(Zip Code)	× – ST
			ARIZ
(Owner's	Name - Please Print)		
			(Owner's Signature)
(Stre	et or P.O. Box)		E ICE
(City)	(State)	(Zip Code)	A Company of the Comp

RS 3/26/68

			•
(Owner's Name - Please Print)	(Owne	er's Signature)	
(Street or P.O. Box)	(City)	(State)	(Zip Code)
		21	œ
(Owner's Name - Please Print)	(Owne	er's Signature)	M RR
(Street or P.O. Box)	(City)	(State)	(Zip Code)
		q / AR	IVE
(Owner's Name - Please Print)	(Owne	er's Signatute)	OFF
(Street or P.O. Box)	(City)	(State)	(Zip Code)
(Owner's Name - Please Print)	(Owne	er's Signature)	
(Street or P.O. Box)	(City)	(State)	(Zip Code)

INSTRUCTIONS

- This certification is made under the provisions of § 1744 of Title 43 and § 28-28k of Title 30 of the United States Code; and the regulations thereunder (43 CFR Part 3830).
- The claimant(s) must fill in the dates in paragraph 1 for the beginning and ending of the assessment year for which this waiver is sought.
- 3. The claimant(s) must fill in the date in paragraph 2 for the beginning of the assessment year for which this waiver is sought.
- All claim and site names and Bureau of Land Management (BLM) serial numbers must be listed for the mining claims, mill sites, and tunnel sites for which the waiver is sought.
- All owners of the mining claims, mill sites, and tunnel sites and their addresses must be given.
- 6. This waiver form must be signed by all the claimants or their designated agent, in original form. If an agent is designated, a notarized designation of agent, signed by all of the claimants with proper address given, must be submitted with this waiver.
- 7. This form must be filed no later than September 1st for the upcoming assessment year in the BLM State Office where the mining claims or sites are recorded, or the waiver cannot be granted by the BLM. (Example: to obtain a waiver for the assessment year 2000, which begins at noon on September 1, 1999, you must qualify for and file for a waiver no later than September 1, 1999, in the proper BLM State Office).
- 8. For all mining claims which require assessment work, you must record an affidavit of labor on or before the December 30th immediately following the filing of this waiver. For all other mining claims or sites waived, you must record a notice of intent to hold on or before the December 30th immediately following the filing of this waiver.
- 9. Mill and tunnel sites may also be listed upon this waiver and be waived from payment of the maintenance fee. A notice of intent to hold for these sites is required to be filed by the December 30th following the filing of this waiver.

NOTICE/BURDEN HOURS STATEMENT

The Privacy Act of 1974, as amended, and the regulation in 43 CFR 2.48(d) provide that you be furnished the following information in connection with the information required by this certification of waiver from rental fees.

AUTHORITY: 30 U.S.C. 28-28k; 43 U.S.C. 1201, 1457, 1740, and 1744; and 43 CFR 3830.

PRINCIPLE PURPOSE: This information is to be used to verify that the owner(s) (claimants) of a mining claim has complied with 30 U.S.C. 28f and is entitled to perform assessment work in lieu of paying the maintenance fee for the mining claims listed on this form.

ROUTINE USE: (1) Adjudication of the claimant(s) certification of waiver from paying the maintenance fee otherwise required by 30 U.S.C. 28f. (2) Disclosure may be made to appropriate Federal agencies when location is made within the agency's geographic area of responsibility. (3) Information from the record and/or the record will be transferred to the appropriate Federal, State, or local agency, or a member of the public in response to a specific request for pertinent information. (4) Information may also be provided to the Department of Justice or in a proceeding before a court or adjudicative body; or to Federal, State, local or foreign agencies when needed for enforcement of civil or criminal codes or applicable regulations concerning title rights upon the public land.

EFFECT OF NOT PROVIDING INFORMATION: Disclosure of this information is required by 30 U.S.C. 28f and 43 CFR Part 3830 for those qualified claimants wishing to take the small miner waiver allowed. Failure to supply the information required in this form to support the claimants certification of waiver from payment of the otherwise required maintenance fees will result in the waiver being disallowed and the mining claims subject to forfeiture by BLM under 30 U.S.C. 28i.

The Paperwork Reduction Act of 1995 requires us to inform you that:

This information is being collected to allow the BLM to determine if you qualify for a waiver from the payment of \$100 per mining claim or site maintenance fee established in 30 U.S.C. 28f and the implementing regulations at 43 CFR 3830. A response to this request is required in accordance with the statute to obtain your benefit.

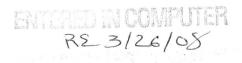
BLM would like you to know that you do not have to respond to this, or any other, Federal agency-sponsored information collection unless it displays a currently valid OMB control number.

Public reporting burden for this form is estimated to average 20 minutes (.33 hours) per response, including time to review instructions, gathering and maintaining data, and completing and reviewing the form. Direct comments regarding this burden estimate, or any other aspect of this form, to the U.S. Department of the Interior, Bureau of Land Management, (1004-0114) Bureau Information Collection Clearance Officer (WO-630), Mail Stop 401 LS, 1849 C St., N.W., Washington, D.C. 20240.

FOR OFFICIAL USE ONLY

When Recorded Return Document to: REGITATELY ROBERG AZ 85334 Check here is this is a change of address. Telephone: 760 899 3890 E-mail address:	Ama 357879
AFFIDAVIT OF PERFORMANCE OF ANNUAL WORK	LA PAZ COUNTY
1. State of Arizona, County of LA PAZ solvented at (Address) 48 798 SOUR OUT RO City EHRINDING County LA PAZ	BLM Date Stamp PHOENIX, AR PHOENIX, AR States, more than a citizen of the United States, are true and
5. That I am personally acquainted with the mining claim(s). The work and expense of the owner(s) of said claim(s). Said contiguous group of claims, (optional) Mining District; Line No. NUMBER CLAIM/SITE NAME COUNTY RECORDER DATA (If available) 1 357880 John Wayn Parker AT 2 357879 RAINMAKER PARKER AT 3	County, Arizona.

Form: MCF108 Revised Jan. 2006 Page 1 of 2



	BLM Date Stamp	B.L.M. AZ STATE OFFICE 2008 FEB 9 A 7: 44 PHOFNIX. ARIZONA
7		
8		
5. That between the dates starting at 12 o'clock noon or dollar specific properties of a contiguous group of claims for the benefit of all, not in		
September 1, 20 8 at least a grown at least a grown said claim(s) or upon one or more of a contiguous a contiguous group of claims for the benefit of all, not in 7. That the following persons were employed to perform the contiguous grown and improvements performed were:	The work and	IAC
8. That the work and improvements performed		
9. Dated: Feb 14 Signature: Signature: Signature:	Delig this 14th day of FE	B 20 08
9. Dated: POT SWORN TO before me a Notary	Public, this 14th day of FE	
By: GREGI J LACEY Notary Public Factory Baker Notary Public Facines 10-29-2008	KAT NOT.	OFFICIAL SEAL HRYN I. BAKER ARY PUBLIC - ARIZONA A PAZ COUNTY nm. Expires Oct. 29, 2008
My Commission Expires	No. of Claims:x \$10	= 20.00
Bureau of Land Management	Check No.: #5532 Init	1110_
Arizona State Office www.az.blm.gov	For BLM Use Only	

Form: MCF108 Revised Jan. 2006 Page 2 of 2

United States Departm of the Interior Bureau of Land Management

BUSINESS & SUPPORT SVCS DIV ONE N CENTRAL AVE SUITE 800 PHOENIX, AZ 85004 -4427

Phone: (602) 417-9200

No:

1655962

Receipt

Transaction #: 1710269

Date of Transaction: 02/19/2008

CUSTOMER: GREG J LACEY

BOX 446

EHRENBERG, AZ 85334

LINE #	QTY	DESCRIPTION	REMARKS	UNIT PRICE	TOTAL
1	1.00	LOCATABLE MINERALS / MINING CLAIMS-NOT NEW- UNADJUD,ONE AUTH NO. ONLY / MINING CLAIM MONEY RECEIVED (455) CASES: AMC357879/\$20.00	POL/2 WAV	- n/a -	20.00
			TOTA	L:	\$20.00

PAYMENT INFORMATION						
1	AMOUNT:	\$20.00	POSTMARKED:	2/14/08 0:00		
	TYPE:	CHECK	RECEIVED:	02/19/2008		
	CHECK NO:	93408195532				
		LACEY, GREG BOX 446 EHRENBERG AZ 85334				

REMARKS	

This receipt was generated by the automated BLM Collections and Billing System and is a paper representation of a portion of the official electronic record contained therein.

			• ,
(Owner's Name - Please Print)	(Owne	er's Signature)	
(Street or P.O. Box)	(City)	(State)	(Zip Code)
(Owner's Name - Please Print)	(Owne	er's Signature)	
(Street or P.O. Box)	(City)	(State)	(Zip Code)
(Owner's Name - Please Print)	(Owne	er's Signature)	
(Street or P.O. Box)	(City)	(State)	(Zip Code)
(Owner's Name - Please Print)	(Owne	er's Signature)	
(Street or P.O. Box)	(City)	(State)	(Zip Code)

INSTRUCTIONS

- This certification is made under the provisions of § 1744 of Title 43 and § 28-28k of Title 30 of the United States Code; and the regulations thereunder (43 CFR Part 3830).
- The claimant(s) must fill in the dates in paragraph 1 for the beginning and ending of the assessment year for which this waiver is sought.
- The claimant(s) must fill in the date in paragraph 2 for the beginning of the assessment year for which this waiver is sought.
- All claim and site names and Bureau of Land Management (BLM) serial numbers must be listed for the mining claims, mill sites, and tunnel sites for which the waiver is sought.
- All owners of the mining claims, mill sites, and tunnel sites and their addresses must be given.
- 6. This waiver form must be signed by all the claimants or their designated agent, in original form. If an agent is designated, a notarized designation of agent, signed by all of the claimants with proper address given, must be submitted with this waiver.
- 7. This form must be filed no later than September 1st for the upcoming assessment year in the BLM State Office where the mining claims or sites are recorded, or the waiver cannot be granted by the BLM. (Example: to obtain a waiver for the assessment year 2000, which begins at noon on September 1, 1999, you must qualify for and file for a waiver no later than September 1, 1999, in the proper BLM State Office).
- 8. For all mining claims which require assessment work, you must record an affidavit of labor on or before the December 30th immediately following the filing of this waiver. For all other mining claims or sites waived, you must record a notice of intent to hold on or before the December 30th immediately following the filing of this waiver.
- 9. Mill and tunnel sites may also be listed upon this waiver and be waived from payment of the maintenance fee. A notice of intent to hold for these sites is required to be filed by the December 30th following the filing of this waiver.

NOTICE/BURDEN HOURS STATEMENT

The Privacy Act of 1974, as amended, and the regulation in 43 CFR 2.48(d) provide that you be furnished the following information in connection with the information required by this certification of waiver from rental fees.

AUTHORITY: 30 U.S.C. 28-28k; 43 U.S.C. 1201, 1457, 1740, and 1744; and 43 CFR 3830.

PRINCIPLE PURPOSE: This information is to be used to verify that the owner(s) (claimants) of a mining claim has complied with 30 U.S.C. 28f and is entitled to perform assessment work in lieu of paying the maintenance fee for the mining claims listed on this form.

ROUTINE USE: (1) Adjudication of the claimant(s) certification of waiver from paying the maintenance fee otherwise required by 30 U.S.C. 28f. (2) Disclosure may be made to appropriate Federal agencies when location is made within the agency's geographic area of responsibility. (3) Information from the record and/or the record will be transferred to the appropriate Federal, State, or local agency, or a member of the public in response to a specific request for pertinent information. (4) Information may also be provided to the Department of Justice or in a proceeding before a court or adjudicative body; or to Federal, State, local or foreign agencies when needed for enforcement of civil or criminal codes or applicable regulations concerning title rights upon the public land.

EFFECT OF NOT PROVIDING INFORMATION: Disclosure of this information is required by 30 U.S.C. 28f and 43 CFR Part 3830 for those qualified claimants wishing to take the small miner waiver allowed. Failure to supply the information required in this form to support the claimants certification of waiver from payment of the otherwise required maintenance fees will result in the waiver being disallowed and the mining claims subject to forfeiture by BLM under 30 U.S.C. 28i.

The Paperwork Reduction Act of 1995 requires us to inform you that:

This information is being collected to allow the BLM to determine if you qualify for a waiver from the payment of \$100 per mining claim or site maintenance fee established in 30 U.S.C. 28f and the implementing regulations at 43 CFR 3830. A response to this request is required in accordance with the statute to obtain your benefit.

BLM would like you to know that you do not have to respond to this, or any other, Federal agency-sponsored information collection unless it displays a currently valid OMB control number.

Public reporting burden for this form is estimated to average 20 minutes (.33 hours) per response, including time to review instructions, gathering and maintaining data, and completing and reviewing the form. Direct comments regarding this burden estimate, or any other aspect of this form, to the U.S. Department of the Interior, Bureau of Land Management, (1004-0114) Bureau Information Collection Clearance Officer (WO-630), Mail Stop 401 LS, 1849 C St, N.W., Washington, D.C. 20240.

ANOSIRA, XINJOHA LOU OFFICIAL USE ONLY

18:9 A 8- DUA FOUS

B.L.M. AZ STATE OFFICE

Form 3830-2 (March 2007)

UNITED STATES DEPARTMENT OF THE INTERIOR BUREAU OF LAND MANAGEMENT



FORM APPROVED OMB NO. 1004-0114 Expires: February 28, 2010

MAINTENANCE FEE WAIVER CERTIFICATION

SEE INSTRUCTIONS ON REVERSE

1. This small miner waiver is filed for the assessment year beginning at noon on September 1,200 and ending at noon on September 1,200

2. The undersigned and all related parties owned ten or fewer mining claims, mill, or tunnel sites located and maintained on Federal lands in the United States of America on September 1, 07.

3. The undersigned have performed the assessment work required by law for each mining claim listed prior to filing this waiver and understand that by filing this form; an affidavit of assessment work must be recorded by the December 30th following the filing of this waiver.

4. The undersigned understand that if the assessment work obligation has not yet come due under 30 U.S.C. 28 (for those claims in their first assessment year only); a notice of intent to hold reciting this condition must be recorded by the December 30th following the filing of this waiver.

5. The undersigned understand that mill and tunnel sites may also be listed upon this waiver and be waived from payment of the maintenance fee; and that a notice of intent to hold for these sites is required to be recorded by the December 30th immediately following the filing of this waiver.

6. The undersigned understand and acknowledge that pursuant to 43 U.S.C. 1212 and 18 U.S.C. 1001; the filing or recording of a false, fictitious, or fraudulent document with the Bureau of Land Management may result in a fine of up to \$250,000, a prison term not to exceed five years, or both.

The mining claims mill or tunnel sites for which this

C	LAIM OR SITE N	IAME	BLM RECORDATION SERIAL NUMBER
1. JOHN WAY	NP		AMC 357880
2. RAIN MAIST	200		
3.	4/2		AMC 357879
4.			
5.			
6.			
7.	9		
8.			
9.			
10.			
		10.	
The owner(s) (claimants) of the above $(\mathcal{R} \cap \mathcal{R})$		sites are:	of at
(Owner's Name -	/		
20 Bay 1533	ricase i iiit)		(Owner's Signature)
(Street or P.	O. Box)	Caccolli	
204NIZSITE	AC	86 276	
(City)	(State)	(Zip Code)	
(Owner's Name -	Please Print)		(Owner's Signature)
(Ctreat or D	O. D		
(Street or P.	O. Box)		
(City)	(State)	(Zip Code)	
	95		
(Owner's Name -	Please Print)		(Owner's Signature)
(Street or P.	ARMONA		
San I kno	O. BOX)		
(City)	(State)	(Zip Code)	25 5/11/2
(Continued on page 2)			₹ 2 8114101

When Recorded Return Document to:				
TRUE LACEY				
1000 1533 AHAN 755111 AZ 05				
MAN 159145 45 87	346			
Check here is this is a change of address	S _~ _			
Telephone:	Y0			
E-mail address:			AMC:	35787
	•	profilementary with the services	within additional invariance	Million and the second distribution of the second
AFFIDAVIT OF PERFORMANCE OF ANNUA	14004	AV AV CAWA	Cornm. Expur-	
ANNOA!	L WORK	estations.	Notary Public	
1. State of Arizona, County of CA PA	7.	TO TO	THE WELL OF	A-IMAN ?
2.1 (Name) CIRPS (MCE-)	ss:	BLM		or we are
		Date	OEN	REC AZEC
3. Reside at (Address) 390 N. L.	Howston	Stamp	OENIX, ARIZONA	
PO DOX 1533			AR 1	NED
CIA TOCALO	R		701	QF OF
County	ATAZ		Ž (OFFICE
State Zip 81396 being duly swom,	depose and say that I am	-141		<u>[1]</u>
eighteen years of age, and that all of the facts set U.S.C. 1001 pertaining to the filing of false. fictitio correct according to the best of my knowledge.	depose and say that I am a t forth in this affidavit, subjec	citizen of the	United State	s, more than
U.S.C. 1001 pertaining to the filing of false. fictitio correct according to the best of my knowledge, interest of the shown in the correct second and address (If not shown in the	us, or fraudulent statements	with the Uni	ted States, a	re true and
4. Owner's name and address (If not shown in Itel	ms 1-3 above).			uru
5. That I am personally acquainted with the				
5. That I am personally acquainted with the mining expense of the owner(s) of said claim(s). Said conf	claim(s). The work and imp	rovements w	ere made by	
(-), July Cont		ed on this doc		and at the
(antion to a st.			ument, are	and at the situated in the
(optional) Mining District;			ument, are	and at the situated in the
Line AMC CLAIM/SITE NAME			ty, Arizona.	and at the situated in the
Line AMC NUMBER CLAIM/SITE NAME	COUNTY RECORDER DATA (If available)		ument, are	situated in the
Line AMC NUMBER CLAIM/SITE NAME	COUNTY RECORDER	TWP	ty, Arizona.	sand at the situated in the
Line AMC NUMBER CLAIM/SITE NAME	COUNTY RECORDER DATA (If available)	Coun	ty, Arizona.	situated in the
Line AMC NUMBER CLAIM/SITE NAME	COUNTY RECORDER DATA (If available)	TWP	RNG	situated in the
Line AMC NUMBER CLAIM/SITE NAME	COUNTY RECORDER DATA (If available)	TWP	ty, Arizona.	situated in the
Line No. NUMBER CLAIM/SITE NAME 1 357880 TOHN WAYNE 2 357879 RAIN MASSA 3	COUNTY RECORDER DATA (If available)	TWP	RNG	situated in the
Line No. AMC NUMBER CLAIM/SITE NAME 1 357880 JOHN WAYNE 2 357879 RAIN MASER	COUNTY RECORDER DATA (If available)	TWP	RNG	situated in the
Line NO. NUMBER CLAIM/SITE NAME 1 357880 TOHN WAYNE 2 357879 RAIN MASSA 3	COUNTY RECORDER DATA (If available)	TWP	RNG	situated in the
Line No. NUMBER CLAIM/SITE NAME 1 357880 TOHN WAYNE 2 357879 RAIN MASER 3	COUNTY RECORDER DATA (If available)	TWP	RNG	situated in the

Form: MCF108 Revised Jan. 2006 Page 1 of 2

RE 8/16/07

				B1.M Date Stamp		PHOENIX, ARIZONA	2007 AUG -8 A 9:	RECEIVED OFFICE
7					`		w	
8								-
	· · · · · · · · · · · · · · · · · · ·							4
10		dates starting at 12 o'clock n at least \$00					<u> </u>	لـ
a conti	guous group o	at least \$	erform the work a	ind improvem	ents descri	bed herein	: <u>(J12.09</u>	
9. Date	ed: <u>83-0</u>	Z Signature:	Jotany Public, this	3 d	_ day of _k	Lugus	<u>bo</u> 0	7
	_	SWORN TO before me, a N	dotal y 1 dollo, alle		OTTO .	JAYNE F.	CUSHMAN	
Notary	GREG Public	alas la	hman			Notary Pu La Pa My Comm. Ex	blic - Arizor z County pires Aug 6	
Bures Arizo	ommission Exp au of Land Ma na State Offic az.blm.gov	nagement	Check! Receipt	Claims: S	ユ_x リンBit. 39リン	\$10 = 3	10.00 25	<u></u>

Form: MCF108 Revised Jan. 2006 Page 2 of 2

United States Deparent of the Interior Bureau of Land Management

BUSINESS & SUPPORT SVCS DIV ONE N CENTRAL AVE SUITE 800 PHOENIX, AZ 85004 -4427

Phone: (602) 417-9200

No:

1539420

Receipt

Transaction #: 1590718
Date of Transaction: 08/08/2007

CUSTOMER: GREG LACEY
PO BOX 1533

QUARTZSITE,AZ 85346

LINE #	QTY	DESCRIPTION	REMARKS	UNIT PRICE	TOTAL
1	1.00	LOCATABLE MINERALS / MINING CLAIMS-NOT NEW-UNADJUD,ONE AUTH NO. ONLY / MINING CLAIM MONEY RECEIVED (455) CASES: AMC357880/\$20.00	POL/WAIVER (2)	- n/a -	20.00
			TOTA	L:	\$20.00

	PAYMENT INFORMATION						
1	AMOUNT:	\$20.00	POSTMARKED:	8/3/07 0:00			
	TYPE:	CHECK	RECEIVED:	08/08/2007			
	CHECK NO:	08-727121213					
		LACEY, GREG PO BOX 1533 QUARTZSITE AZ 85346					

REMARKS	

This receipt was generated by the automated BLM Collections and Billing System and is a paper representation of a portion of the official electronic record contained therein.

Amc 357879

Form 3830-2 (January 2000)

UNITED STATES DEPARTMENT OF THE INTERIOR BUREAU OF LAND MANAGEMENT

MAINTENANCE FEE WAIVER CERTIFICATION

FORM APPROVED OMB NO. 1004-0114 Expires: December 31, 2002

SEE INSTRUCTIONS ON REVERSE

- 1. This small miner waiver is filed for the assessment year beginning at noon on September 1, 2004 and ending at noon on September 1, 2005
- 2. The undersigned and all related parties owned ten or fewer mining claims, mill, or tunnel sites located and maintained on Federal lands in the United States of America on September 1,
- 3. The undersigned have performed the assessment work required by law for each mining claim listed prior to filing this waiver and understand that by filing this form; an affidavit of assessment work must be recorded by the December 30th following the filing of this waiver.
- 4. The undersigned understand that if the assessment work obligation has not yet come due under 30 U.S.C. 28 (for those claims in their first assessment year only); a notice of intent to hold reciting this condition must be recorded by the December 30th following the filing of this waiver.
- 5. The undersigned understand that mill and tunnel sites may also be listed upon this waiver and be waived from payment of the maintenance fee; and that a notice of intent to hold for these sites is required to be recorded by the December 30th immediately following the filing of this waiver.
- 6. The undersigned understand and acknowledge that pursuant to 43 U.S.C. 1212 and 18 U.S.C. 1001; the filing or recording of a false, fictitious, or fraudulent document with the Bureau of Land Management may result in a fine of up to \$250,000, a prison term not to exceed five years, or both.

	CLAIM OR SITE	NAME	BLM RECORDATION SERIAL NUME		
1. John	WAYNE	>	AMC 357880		
2. RAIN	MAKER	_	Ame 357879		
3.					
4.					
5.			***		
6.			PH. 2005		
7.			OSTAA UL MSR		
8.			XE 2		
9.			AFT D GEO		
10.	-				
The owner(s) (claimants) of the a	CELY	nd sites are:	27		
(Owner's N PO BOX 1533 (Street (City)	or P.O. Box) A Z (State)	85374 (Zip Code)	(Owner's Signature)		
	ame - Please Print)		(Owner's Signature)		
(Street	or P.O. Box)				
(City)	(State)	(Zip Code)			
(Owner's Na	nme - Please Print)		(Owner's Signature)		
	or P.O. Box)		ENTERED INTO COMPUTER		
(City) (State) (Zip Code)			OUNTOICH		

(Owner's Name - Please Print)		ner's Signature)	· · · · · · · · · · · · · · · · · · ·
(Street or P.O. Box)	(City)	(State)	(Zip Code)
(Owner's Name - Please Print)	(Ow	ner's Signature)	
(Street or P.O. Box)	(City)	(State)	(Zip Code)
(Owner's Name - Please Print)	(Ow	vner's Signature)	
(Street or P.O. Box)	(City)	(State)	(Zip Code
(Owner's Name - Please Print)	(Ov	vner's Signature)	
(Street or P.O. Box)	(City)	(State)	(Zip Code

- This certification is made under the provisions of § 1744 of Title 43 and § 28-28k of Title 30 of the United States Code; and the regulations thereunder (43 CFR Part 3830).
- 2. The claimant(s) must fill in the dates in paragraph 1 for the beginning and ending of the assessment year for which this waiver is sought.
- 3. The claimant(s) must fill in the date in paragraph 2 for the beginning of the assessment year for which this waiver is sought.
- All claim and site names and Bureau of Land Management (BLM) serial numbers must be listed for the mining claims, mill sites, and tunnel sites for which the waiver is sought.
- All owners of the mining claims, mill sites, and tunnel sites and their addresses must be given.
- 6. This waiver form must be signed by all the claimants or their designated agent, in original form. If an agent is designated, a notarized designation of agent, signed by all of the claimants with proper address given, must be submitted with this waiver.
- 7. This form must be filed no later than September 1st for the upcoming assessment year in the BLM State Office where the mining claims or sites are recorded, or the waiver cannot be granted by the BLM. (Example: to obtain a waiver for the assessment year 2000, which begins at noon on September 1, 1999, you must qualify for and file for a waiver no later than September 1, 1999 in the proper BLM State Office).
- 8. For all mining claims which require assessment work, you must record an affidavit of labor on or before the December 30th immediately following the filing of this waiver. For all other mining claims or sites waived, you must record a notice of intent to hold on or before the December 30th immediately following the filing of this waiver.
- Mill and tunnel sites may also be listed upon this waiver and be waived from
 payment of the maintenance fee. A notice of intent to hold for these sites is
 required to be filed by the December 30th following the filing of this waiver.

NOTICE/BURDEN HOURS STATEMENT

The Privacy Act of 1974, as amended, and the regulation in 43 CFR 2.48(d) provide that you be furnished the following information in connection with the information required by this certification of waiver from rental fees.

AUTHORITY: 30 U.S.C. 28-28k; 43 U.S.C. 1201, 1457, 1740, and 1744; and 43 CFR 3830.

PRINCIPLE PURPOSE: This information is to be used to verify that the owner(s) (claimants) of a mining claim has complied with 30 U.S.C. 28f and is entitled to perform assessment work in lieu of paying the maintenance fee for the mining claims listed on this form.

ROUTINE USE: (1) Adjudication of the claimant(s) certification of waiver from paying the maintenance fee otherwise required by 30 U.S.C. 28f. (2) Disclosure may be made to appropriate Federal agencies when location is made within the agency's geographic area of responsibility. (3) Information from the record and/or the record will be transferred to the appropriate Federal, State, or local agency, or a member of the public in response to a specific request for pertinent information. (4) Information may also be provided to the Department of Justice or in a proceeding before a court or adjudicative body; or to Federal, State, local or foreign agencies when needed for enforcement of civil or criminal codes or applicable regulations concerning title rights upon the public land.

EFFECT OF NOT PROVIDING INFORMATION: Disclosure of this information is required by 30 U.S.C. 28f and 43 CFR Part 3830 for those qualified claimants wishing to take the small miner waiver allowed. Failure to supply the information required in this form to support the claimants certification of waiver from payment of the otherwise required maintenance fees will result in the waiver being disallowed and the mining claims subject to forfeiture by BLM under 30 U.S.C. 28i.

The Paperwork Reduction Act of 1995 requires us to inform you that:

This information is being collected to allow the BLM to determine if you qualify for a waiver from the payment of \$100 per mining claim or site maintenance fee established in 30 U.S.C. 28f and the implementing regulations at 43 CFR 3830. A response to this request is required in accordance with the statute to obtain your benefit.

BLM would like you to know that you do not have to respond to this, or any other, Federal agency-sponsored information collection unless it displays a currently valid OMB control number.

Public reporting burden for this form is estimated to average 8 minutes (0.133 hours) per response, including time to review instructions, gathering and maintaining data, and completing and reviewing the form. Direct comments regarding this burden estimate, or any other aspect of this form, to the U.S. Department of the Interior, Bureau of Land Management, (1004-0114) Bureau Clearance Officer (WO-630), Mail Stop 401 LS, 1849 C St., N.W., Washington, D.C. 20240.

FOR OFFICIAL USE ONLY

$AB^{\prime}_{a}(t)$, $AB^{\prime}_{a}(t)$, $AB^{\prime}_{a}(t)$		
Return Document to:		A3850-1 (NOV. 2001
PO Bex 1533	No. of Claims: x \$	
BUARTZSITE AZ 85346	1	\$5 = eck No.:
Telephone: 760 899 3890	Init: FOR BLM US	E ONII V
	FOR BEIN US	E ONL Y
AFFIDAVIT OF PERFORMANCE OF ANNUAL reverse side of this document.	WORK. Also fill in Items 1	I through 9 and the
NOTIOE OF INTENTION TO MAKE		
NOTICE OF INTENTION TO HOLD. I intend to hold document for the calendar year 20 . Also fill in Items 1 thro	the claims(s)/site(s) listed on ugh 4 and Item 9.	the reverse side of this
Notices of Intention to Hold are for mill sites and tunnel sites or for minin	a claims when concerns	
Togal diddo of Whichief the dilliudi dssessille()[has been slishended, deferred	Of not yet approach. The file-	
To the original to the control of complying with teneral and state laws	s nortaining to the no-forman	
work. Notices of Intention to Hold for mill sites or tunnel sites need not be with the Bureau of Land Management (BLM) must be identical to the one	ia county recorded - English	
Evidence of Annual Assessment Work or a Notice of Intention to Hold mu	st be filed each calendar year	following the calendar
year in which the claim/site was located. All claims listed on a single affic	lavit must be contiguous.	Tonowing the calendar
1. State of Arizona, County of LA PAZ		
2. I, (Name) GREG LACEY	ss:	
	. /	
A		
City QUARTESITE, County LA PAZ	, StateZi	p <u>8534</u> 6
being duly sworn, deposes and says that he/she is a citizen of the United St facts set forth in this affidavit/notice, subject to the provisions and penaltic fictitious, or fraudulent statements with the United States, are true and information and belief.	e of 1911 C C 1001	
4 Owner's name and address (if		
4. Owner's name and address (If not shown in Items 1-3 above). Check	here if this is a change of ad	ldress. □
5 That I am never relle		
5. That I am personally acquainted with the mining claim(s). The work are of the owner(s) of said claim(s). Said contiguous group of claims, listed on the owner(s) of said claim(s).	nd improvements were made	by and at the expense
of the owner(s) of said claim(s). Said contiguous group of claims, listed on the contiguous group of claims.	ne reverse side of this docume	ent, are situated in the
6. That between the dates starting at 12 o'clock noon on September 1, 20	$\frac{Q \mathcal{L}}{Q}$ and ending at 12 o'closed	ck noon on September
claim(s) or upon one or more of a contiguous group of claims for the hand	improvements were done and	d performed upon said
group of claims for the benefit of all, not including the location work.	to or any or writing of partity of	atside of a contiguous
7. That the following persons were employed to perform the work and im		
- OVER DUR DAN PRINCES 1202		
TAVOVAC	NTERED INTO CO	N. a.
AND THE PROPERTY OF THE PROPER	NTERED INTO CO	MPUTER
	199107 013	- 101

That the work and improvements perfo	ormed were:			
averburden B	emou ac	0		
		//		
Dated: July 20 05 JBSCRIBED AND SWORN TO before me	Signature: 20	day of FLAY P. RANDOLPH FLAY P. RANDOLPH	leg	,20 🔼
otary Public Y COMMISSION EXPIRES the claims/sites have consecutive BLM	Shall I	Notary Public La Paz County	Section(s), the	ey may be listed
the claims/sites have consecutive BLM	numbers and are in the	le Sallio Tottille		
s follows:	A MC 19640 - 49	Dkt/Pg 1025/1-10 Recording #9106173-82	4N 20	W 36
	Sérial Number ANJC 357880 AMC 357879	Dkt/Pg or Record # of Orig Location Notice	<u> </u>	NG SECISI RW 25 W S/W 40f2
BLM requires a\$5 nonrefundable serv (not the 31 st). Mail to: Bureau of Land Management 222 North Central Avenue Phoenix, Arizona 85004-2203 602-417-9200	ice charge for each mir	ning claim, mill site or tunnel si	te payable on o	or before December

This form is for the purpose of complying with the laws of the United States Department of the Interior, Bureau of Land Management and the State of Arizona pertaining to assessment work and/or notice of intention to hold. 30 U.S.C. 28, 43 CFR 3833.2, ARS 27-208. Subject to Paperwork Reduction Act and Privacy Act statements available at the BLM AZ State Office. This form is not copyrighted. It may be reproduced without permission.

RECEIVEIT
BUREAU OF
LAND MANAGEMENT

2005 JUL 21 P 1: 27

ARIZONA
STATE OFFICE
PHOENIX, ARIZONAS
BLM Date

United States Department of the Interior Bureau of Land Management

BUSINESS & SUPPORT SVCS DIV 222 N CENTRAL AVE PHOENIX, AZ 85004 -2203 Phone: (602) 417-9200 Receipt
No: 1114335

Transaction #: 1153111

Date of Transaction: 07/21/2005

CUSTOMER: GREG LACY

P.O. BOX 1533

QUARTZSITE, AZ 85346

LINE #	QTY	DESCRIPTION	REMARKS	UNIT PRICE	TOTAL
1	1.00	LOCATABLE MINERALS / MINING CLAIMS-NOT NEW-UNADJUD,ONE AUTH NO. ONLY / MINING CLAIM MONEY RECEIVED (455) CASES: AMC357879/\$10.00	POL 2005 (2)	- n/a -	10.00
			ТОТА	AL:	\$10.00

		PAYMENT INFORMATION		
1	AMOUNT:	\$10.00	POSTMARKED:	07/20/2005
	TYPE:	CHECK	RECEIVED:	07/21/2005
	CHECK NO:	63-03875167		
		LACEY, GREG P.O. BOX 1533 QUARTZSITE AZ 85346		

	REMARKS
WAIVER FILED WITH POL	

This receipt was generated by the automated BLM Collections and Billing System and is a paper representation of a portion of the official electronic record contained therein.

Form 3830-2 (January 2000)

UNITED STATES DEPARTMENT OF THE INTERIOR BUREAU OF LAND MANAGEMENT

MAINTENANCE FEE WAIVER CERTIFICATION

FORM APPROVED OMB NO. 1004-0114

OMB NO. 1004-0114 Expires: December 31, 2002 AMC 357879

SEE INSTRUCTIONS ON REVERSE

1. This small miner waiver is filed for the assessment year beginning at noon on September 1, 200 and ending at noon on September 1, 200 4

2. The undersigned and all related parties owned ten or fewer mining claims, mill, or tunnel sites located and maintained on Federal lands in the United States of America on September 1, 2013. 2004

3. The undersigned have performed the assessment work required by law for each mining claim listed prior to filing this waiver and understand that by filing this form; an affidavit of assessment work must be recorded by the December 30th following the filing of this waiver.

- 4. The undersigned understand that if the assessment work obligation has not yet come due under 30 U.S.C. 28 (for those claims in their first assessment year only); a notice of intent to hold reciting this condition **must** be recorded by the December 30th following the filing of this waiver.
- 5. The undersigned understand that mill and tunnel sites may also be listed upon this waiver and be waived from payment of the maintenance fee; and that a notice of intent to hold for these sites is required to be recorded by the December 30th immediately following the filing of this waiver.
- 6. The undersigned understand and acknowledge that pursuant to 43 U.S.C. 1212 and 18 U.S.C. 1001; the filing or recording of a false, fictitious, or fraudulent document with the Bureau of Land Management may result in a fine of up to \$250,000, a prison term not to exceed five years, or both.
- 7. The mining claims, mill or tunnel sites for which this waiver from payment of the maintenance fees is requested are:

	(CLAIM OR SIT	E NAME	BLM RECORDATION SERIAL NUMBER
1.	JOHN	WAYNE		AMC 357880
2.	RAIN MAKER			AMC 357879
3.		F. 4	11/207	Conversion and State Sta
4.				700 LA
5.				
6.				
7.				<u> </u>
8.			- 1-1-1	
9.			,	
10.		Section 1	The second secon	
	P.O. BOX 153 (Street or I) QUARTZSITE (City) (Owner's Name	AZ (State)	85346 (Zip Code)	(Owner's Signature)
	(Owner's Name -	· Flease Film()		(Owner's Signature)
	(Street or F	P.O. Box)		
	(City)	(State)	(Zip Code)	
	(Owner's Name -	Please Print)		(Owner's Signature)
	(Street or P	(State)	(Zip Code)	ENTERED IN COMPUTER

(Owner's Name - Please Print)	(Own	ner's Signature)	
(Constant D.O. Bar)		- (6)	
(Street or P.O. Box)	(City)	(State)	(Zip Code)
	•		
(Owner's Name - Please Print)	(Owi	ner's Signature)	
(Street or P.O. Box)	(City)	(State)	(Zip Code)
(Owner's Name - Please Print)	(Own	ner's Signature)	
(Street or P.O. Box)	(City)	(State)	(Zip Code)
(Owner's Name - Please Print)	(Owr	ner's Signature)	
(Street or P.O. Box)	(City)	(State)	(Zip Code)

INSTRUCTIONS

- This certification is made under the provisions of § 1744 of Title 43 and § 28-28k of Title 30 of the United States Code; and the regulations thereunder (43 CFR Part 3830).
- 2. The claimant(s) must fill in the dates in paragraph 1 for the beginning and ending of the assessment year for which this waiver is sought.
- 3. The claimant(s) must fill in the date in paragraph 2 for the beginning of the assessment year for which this waiver is sought.
- All claim and site names and Bureau of Land Management (BLM) serial numbers must be listed for the mining claims, mill sites, and tunnel sites for which the waiver is sought.
- All owners of the mining claims, mill sites, and tunnel sites and their addresses must be given.
- 6. This waiver form must be signed by all the claimants or their designated agent, in original form. If an agent is designated, a notarized designation of agent, signed by all of the claimants with proper address given, must be submitted with this waiver.
- 7. This form must be filed no later than September 1st for the upcoming assessment year in the BLM State Office where the mining claims or sites are recorded, or the waiver cannot be granted by the BLM. (Example: to obtain a waiver for the assessment year 2000, which begins at noon on September 1, 1999, you must qualify for and file for a waiver no later than September 1, 1999 in the proper BLM State Office).
- 8. For all mining claims which require assessment work, you must record an affidavit of labor on or before the December 30th immediately following the filing of this waiver. For all other mining claims or sites waived, you must record a notice of intent to hold on or before the December 30th immediately following the filing of this waiver.
- Mill and tunnel sites may also be listed upon this waiver and be waived from payment of the maintenance fee. A notice of intent to hold for these sites is required to be filed by the December 30th following the filing of this waiver.

NOTICE/BURDEN HOURS STATEMENT

The Privacy Act of 1974, as amended, and the regulation in 43 CFR 2.48(d) provide that you be furnished the following information in connection with the information required by this certification of waiver from rental fees.

AUTHORITY: 30 U.S.C. 28-28k; 43 U.S.C. 1201, 1457, 1740, and 1744; and 43 CFR 3830.

PRINCIPLE PURPOSE: This information is to be used to verify that the owner(s) (claimants) of a mining claim has complied with 30 U.S.C. 28f and is entitled to perform assessment work in lieu of paying the maintenance fee for the mining claims listed on this form.

ROUTINE USE: (1) Adjudication of the claimant(s) certification of waiver from paying the maintenance fee otherwise required by 30 U.S.C. 28f. (2) Disclosure may be made to appropriate Federal agencies when location is made within the agency's geographic area of responsibility. (3) Information from the record and/or the record will be transferred to the appropriate Federal, State, or local agency, or a member of the public in response to a specific request for pertinent information. (4) Information may also be provided to the Department of Justice or in a proceeding before a court or adjudicative body; or to Federal, State, local or foreign agencies when needed for enforcement of civil or criminal codes or applicable regulations concerning title rights upon the public land.

EFFECT OF NOT PROVIDING INFORMATION: Disclosure of this information is required by 30 U.S.C. 28f and 43 CFR Part 3830 for those qualified claimants wishing to take the small miner waiver allowed. Failure to supply the information required in this form to support the claimants certification of waiver from payment of the otherwise required maintenance fees will result in the waiver being disallowed and the mining claims subject to forfeiture by BLM under 30 U.S.C. 28i.

The Paperwork Reduction Act of 1995 requires us to inform you that:

This information is being collected to allow the BLM to determine if you qualify for a waiver from the payment of \$100 per mining claim or site maintenance fee established in 30 U.S.C. 28f and the implementing regulations at 43 CFR 3830. A response to this request is required in accordance with the statute to obtain your benefit.

BLM would like you to know that you do not have to respond to this, or any other, Federal agency-sponsored information collection unless it displays a currently valid OMB control number.

Public reporting burden for this form is estimated to average 8 minutes (0.133 hours) per response, including time to review instructions, gathering and maintaining data, and completing and reviewing the form. Direct comments regarding this burden estimate, or any other aspect of this form, to the U.S. Department of the Interior, Bureau of Land Management, (1004-0114) Bureau Clearance Officer (WO-630), Mail Stop 401 LS, 1849 C.St., N.W., Washington, D.C. 20240.

FOR OFFICIAL USE ONLY

AMC	35	78	79	
11011		10	//	

GREG LACEY	A3850-1(NOV.2001
P.O. BOX 1533	No, of Claims: $2 x $5 = 10,00$
QUARTZSITE AZ. 85346	Receipt No.: Check No.: MO
Telephone: (760) 899 3890 CELL	FOR BLM USE ONLY
AFFIDAVIT OF PERFORMANCE OF ANNUA reverse side of this document.	L WORK. Also fill in Items 1 through 9 and the
NOTICE OF INTENTION TO HOLD. I intend to he document for the calendar year 20_40. Also fill in Items 1 to	
Notices of Intention to Hold are for mill sites and tunnel sites or for m regardless of whether the annual assessment has been suspended, defer to Hold shall not relieve the owner of complying with federal and state work. Notices of Intention to Hold for mill sites or tunnel sites need n with the Bureau of Land Management (BLM) must be identical to the or	rred, or not yet accrued. The filing of a Notice of Intentior laws pertaining to the performance of annual assessmen not be county recorded. For mining claims the form filed
Evidence of Annual Assessment Work or a Notice of Intention to Hold	must be filed each calendar year following the calendar
year in which the claim/site was located. All claims listed on a single	
	os q
State of Arizona, County of LA PAZ	ss: ==>> ===============================
2. I, (Name) GREG LACEY	
3. Reside at (Address) 390 n. WASHINGTON	320 - 3 20
OUADTZCTTE	, State ARIZ Zip 85346
	O D
being duly sworn, deposes and says that he/she is a citizen of the Unite facts set forth in this affidavit/notice, subject to the provisions and per fictitious, or fraudulent statements with the United States, are true information and belief.	nalties of 18 U.S.C. 1001 pertaining to the filing of false
4. Owner's name and address (If not shown in Items 1-3 above). C	heck here if this is a change of address.
5. That I am personally acquainted with the mining claim(s). The woof the owner(s) of said claim(s). Said contiguous group of claims, listed LA PAZ Mining District, LAPAZ	
6. That between the dates starting at 12 o'clock noon on September 1, 20_04_ at least \$_100.00	k and improvements were done and performed upon said
7. That the following persons were employed to perform the work at	nd improvements described herein: GREG LACEY
OVER BURDEN REMOVAL	EMERED IN AUMITURE
	7/15/04 MX

its performed were:ον	ER BURDEN REMOVAL	
Cushman 30/010	Lann Notan	JE F. CUSHMAN Public - Arizona Chartenia, they may be listed
A MC 19640 - 49	Dkt/Pg 1025/1-10 Recording #9106173-82	Expires Aug 30, 2008 4N 20W 36
Serial Number	Dkt/Pg or Record # of Orig Location Notice	TWN <u>SHP RNG SEC(S)</u>
AMC 357880	2003 02419	4N 2W 25
AMC 357879	2003 02420	4N 21W SW 4 OF 2
ce charge for each mining	g claim, mill site or tunnel site p	ayable on or before December 30
reau of Land Managemen essment work and/or not CFR 3833.2, ARS 27-20 and Privacy Act statemer This form is not copyrigi	nt and tice of 8. nts	
	Signature: Dore me, a Notary Public, to Serial Number and are in AMC 19640 - 49 Serial Number AMC 357880 AMC 357879 Serial Management work and/or not CFR 3833.2, ARS 27-20 and Privacy Act statement work and are in the search work and/or not CFR 3833.2, ARS 27-20 and Privacy Act statement work and are in the search work and/or not CFR 3833.2, ARS 27-20 and Privacy Act statement work and/or not CFR 3833.2, ARS 27-20 and Privacy Act statement work and/or not CFR 3833.2, ARS 27-20 and Privacy Act statement work and/or not CFR 3833.2, ARS 27-20 and Privacy Act statement work and/or not CFR 3833.2, ARS 27-20 and Privacy Act statement work and/or not CFR 3833.2, ARS 27-20 and Privacy Act statement work and/or not CFR 3833.2, ARS 27-20 and Privacy Act statement work and/or not CFR 3833.2, ARS 27-20 and Privacy Act statement work and/or not CFR 3833.2, ARS 27-20 and Privacy Act statement work and/or not CFR 3833.2, ARS 27-20 and Privacy Act statement work and/or not CFR 3833.2, ARS 27-20 and Privacy Act statement work and/or not CFR 3833.2, ARS 27-20 and Privacy Act statement work and/or not CFR 3833.2, ARS 27-20 and Privacy Act statement work and/or not CFR 3833.2, ARS 27-20 and Privacy Act statement work and/or not CFR 3833.2, ARS 27-20 and Privacy Act statement work and Architecture work and Architectu	Signature:

United States Department of the Interior Bureau of Land Management

BUSINESS & SUPPORT SVCS DIV 222 N CENTRAL AVE PHOENIX, AZ 85004 -2203 Phone: (602) 417-9200

- Calbarani Salbaran	Receipt	Contract of the Contract of th
No:	904296	The second secon

Transaction #: 938006

Date of Transaction: 07/07/2004

CUSTOMER: GREG LACEY

PO BOX 1533


QUARTZSITE, AZ 85346

LINE#	QTY	DESCRIPTION	REMARKS	UNIT PRICE	TOTAL
1	1.00	LOCATABLE MINERALS / MINING CLAIMS-NOT NEW-UNADJUD,ONE AUTH NO. ONLY / MINING CLAIM MONEY RECEIVED (455) CASES: AMC357880/\$10.00	WAIVER & POL 2004 (2)	- n/a -	10.00
			TOTA	AL:	\$10.00

		PAYMENT INFORMATION	N	
1	AMOUNT:	\$10.00	POSTMARKED:	06/30/2004
	TYPE:	CHECK	RECEIVED:	07/01/2004
	CHECK NO:	06555901048		
		LACEY, GREG PO BOX 1533 QUARTZSITE AZ 85346		

REMARKS

This receipt was generated by the automated BLM Collections and Billing System and is a paper representation of a portion of the official electronic record contained therein.



Return Document to:	A 2050 1 MOV 2001)
(AEG LACE)	A3850-1(NOV.2001)
P.O. Bex 1533	No. of Claims: \mathcal{L} $x \$5 = 10$
QUARTESIA- ARVZONIA 85346	Receipt No.: Check No.: 728 Init: C
Telephone: 760 899 3890 - 928 927 528 5	FOR BLM USE ONLY
CFLC HOM	
AFFIDAVIT OF PERFORMANCE OF ANNUA reverse side of this document.	L WORK. Also fill in Items 1 through 9 and the
NOTICE OF INTENTION TO HOLD. I intend to h document for the calendar year 20 40. Also fill in Items 1 to	old the claims(s)/site(s) listed on the reverse side of this hrough 4 and Item 9.
Notices of Intention to Hold are for mill sites and tunnel sites or for mill regardless of whether the annual assessment has been suspended, defer to Hold shall not relieve the owner of complying with federal and state I work. Notices of Intention to Hold for mill sites or tunnel sites need now with the Bureau of Land Management (BLM) must be identical to the control of the cont	red, or not yet accrued. The filing of a Notice of Intention aws pertaining to the performance of annual assessment of be county recorded. For mining claims the form filed
Evidence of Annual Assessment Work or a Notice of Intention to Hold year in which the claim/site was located. All claims listed on a single	must be filed each calendar year following the calendar affidavit must be contiguous.
1. State of Arizona, County of <u>LA PAZ</u>	ss:
2. I, (Name) (7REG (MCEY	2 2 1/21/
3. Reside at (Address) P.O. Box 1533 - 390 City ONARTZSIJE , County LA PAZ	N. WASHINSION
City QUARTZSIZE County LA PAZ	, State <u>ARIZ</u> Zip <u>\$53</u> 46
being duly sworn, deposes and says that he/she is a citizen of the Unite facts set forth in this affidavit/notice, subject to the provisions and pen fictitious, or fraudulent statements with the United States, are true information and belief.	alties of 18 U.S.C. 1001 pertaining to the filing of false,
4. Owner's name and address (If not shown in Items 1-3 above). C	heck here if this is a change of address.
5. That I am personally acquainted with the mining claim(s). The woof the owner(s) of said claim(s). Said contiguous group of claims, listed Mining District, Mining District, (A	
claim(s) or upon one or more of a contiguous group of claims for the group of claims for the benefit of all, not including the location work.	c and improvements were done and performed upon said penefit of all, or wholly or partly outside of a contiguous
	NTERED IN COMPUTER
OUER BURDEN REMOUAL	id improvements described herein: (//cz/) UACZ/
NOTE OUTSELV IN FILLIAN	

		0	
9. Dated: 6 - 6 - 0 =	Signature: 4	and Taxal	•
SUBSCRIBED AND SWORN TO be by Grey Acres Notary Public Guynes MY COMMISSION EXPIRES SI the claims/sites have consecution as follows:	efore me, a Notary Public, t	2 JAYN No.Jin	IEF. CUSHMAN y Public - Arizona Fex County Expires Aug 30 2006 Geographic Augustanus
Sample 1 - 10	A MC 19640 - 49	Dkt/Pg 1025/1-10 Recording #9106173-82	4N 20W 36
Claim/Site Name	Serial Number	Okt/Pg or Record # of Orig Location Notice	TWN <u>SHP RNG SEC(S)</u>
John WAYNE	AMC 357880	2063 02419	4N- 21W -25
RAIN MAKER	AMC 357879	2003 - 0 24BD	4N 21W SW/4 of 2
		·	
BLM requires a \$5 nonrefundable se (not the 31 st). Mail to:	ervice charge for each minin	g claim, mill site or tunnel site p	payable on or before December 30 th

Bureau of Land Management 222 North Central Avenue Phoenix, Arizona 85004-2203 602-417-9200

www.az.blm.gov

This form is for the purpose of complying with the laws of the United States Department of the Interior, Bureau of Land Management and the State of Arizona pertaining to assessment work and/or notice of intention to hold. 30 U.S.C. 28, 43 CFR 3833.2, ARS 27-208. Subject to Paperwork Reduction Act and Privacy Act statements available at the BLM AZ State Office. This form is not copyrighted. It may be reproduced without permission.

ARIZONA STATE OFFICE PHOENIX, ARIZONA

40:11 A P- NUL 8005

RECEIVED AS STATE OF THE MANAGEMENT

United States Department of the Interior Bureau of Land Management

Receipt

BUSINESS & SUPPORT SVCS DIV 222 N CENTRAL AVE PHOENIX, AZ 85004 -2203 Phone: (602) 417-9200

No:

693746

Transaction #: 722346

Date of Transaction: 06/09/2003

CUSTOMER: GREG LACEY

PO BOX 1533

QUARTZSITE, AZ 85346

LINE #	QTY	DESCRIPTION	REMARKS	UNIT PRICE	TOTAL
1	1.00	LOCATABLE MINERALS / MINING CLAIMS-NOT NEW-UNADJUD,ONE AUTH NO. ONLY / MINING CLAIM MONEY RECEIVED (455) CASES: AMC357879/\$10.00	WAIVER & POL 2003 (2)	- n/a -	10.00
			тот	'AL:	\$10.00

	and the second s	PAYMENT INFORMAT	ION
1	AMOUNT:	\$10.00	POSTMARKED: 06/06/2003
	TYPE:	CHECK	RECEIVED: 06/09/2003
	CHECK NO:	228	
		LACEY, GREG J PO BOX 1533 QUARTZSITE AZ 85346	

REMARKS

FAILED VALIDATION: AUTHORIZATION NUMBER IS PENDING

This receipt was generated by the automated BLM Collections and Billing System and is a paper representation of a portion of the official electronic record contained therein.

Form 3830-2 (January 2000)

UNITED STATES DEPARTMENT OF THE INTERIOR BUREAU OF LAND MANAGEMENT

MAINTENANCE FEE WAIVER CERTIFICATION

FORM APPROVED OMB NO. 1004-0114

Expires: December 31, 2002

SEE INSTRUCTIONS ON REVERSE	7,

- 1. This small miner waiver is filed for the assessment year beginning at noon on September 1, 2003.
- 2. The undersigned and all related parties owned ten or fewer mining claims, mill, or tunnel sites located and maintained on Federal lands in the United States of America on September 1, 2002 2003
- 3. The undersigned have performed the assessment work required by law for each mining claim listed prior to filing this waiver and understand that by filing this form; an affidavit of assessment work must be recorded by the December 30th following the filing of this waiver.
- 4. The undersigned understand that if the assessment work obligation has not yet come due under 30 U.S.C. 28 (for those claims in their first assessment year only); a notice of intent to hold reciting this condition must be recorded by the December 30th following the filing of this waiver.
- 5. The undersigned understand that mill and tunnel sites may also be listed upon this waiver and be waived from payment of the maintenance fee; and that a notice of intent to hold for these sites is required to be recorded by the December 30th immediately following the filing of this waiver.
- The undersigned understand and acknowledge that pursuant to 43 U.S.C. 1212 and 18 U.S.C. 1001; the filing or recording of a false, fictitious, or fraudulent document with the Bureau of Land Management may result in a fine of up to \$250,000, a prison term not to exceed five years, or both.

:
ORDATION SERIAL NUMBER
357880
3578 79
to
Signature)
Signature)

			.,, /
(Owner's Name - Please Print)	(Ow	ner's Signature)	
(Street or P.O. Box)	(City)	(State)	(Zip Code)
(Owner's Name - Please Print)	(Ow	rner's Signature)	
(Street or P.O. Box)	(City)	(State)	(Zip Code)
(Owner's Name - Please Print)	(Ow	rner's Signature)	
(Street or P.O. Box)	(City)	(State)	(Zip Code)
(Owner's Name - Please Print)	(Ow	ner's Signature)	
(Street or P.O. Box)	(City)	(State)	(Zip Code)

INSTRUCTIONS

- This certification is made under the provisions of § 1744 of Title 43 and § 28-28k of Title 30 of the United States Code; and the regulations thereunder (43 CFR Part 3830).
- 2. The claimant(s) must fill in the dates in paragraph 1 for the beginning and ending of the assessment year for which this waiver is sought.
- 3. The claimant(s) must fill in the date in paragraph 2 for the beginning of the assessment year for which this waiver is sought.
- All claim and site names and Bureau of Land Management (BLM) serial numbers must be listed for the mining claims, mill sites, and tunnel sites for which the waiver is sought.
- 5. All owners of the mining claims, mill sites, and tunnel sites and their addresses must be given.
- 6. This waiver form must be signed by all the claimants or their designated agent, in original form. If an agent is designated, a notarized designation of agent, signed by all of the claimants with proper address given, must be submitted with this waiver.
- 7. This form must be filed no later than September 1st for the upcoming assessment year in the BLM State Office where the mining claims or sites are recorded, or the waiver cannot be granted by the BLM. (Example: to obtain a waiver for the assessment year 2000, which begins at noon on September 1, 1999, you must qualify for and file for a waiver no later than September 1, 1999 in the proper BLM State Office).
- 8. For all mining claims which require assessment work, you must record an affidavit of labor on or before the December 30th immediately following the filing of this waiver. For all other mining claims or sites waived, you must record a notice of intent to hold on or before the December 30th immediately following the filing of this waiver.
- Mill and tunnel sites may also be listed upon this waiver and be waived from payment of the maintenance fee. A notice of intent to hold for these sites is required to be filed by the December 30th following the filing of this waiver.

NOTICE/BURDEN HOURS STATEMENT

The Privacy Act of 1974, as amended, and the regulation in 43 CFR 2.48(d) provide that you be furnished the following information in connection with the information required by this certification of waiver from rental fees.

AUTHORITY: 30 U.S.C. 28-28k; 43 U.S.C. 1201, 1457, 1740, and 1744; and 43 CFR 3830.

PRINCIPLE PURPOSE: This information is to be used to verify that the owner(s) (claimants) of a mining claim has complied with 30 U.S.C. 28f and is entitled to perform assessment work in lieu of paying the maintenance fee for the mining claims listed on this form.

ROUTINE USE: (1) Adjudication of the claimant(s) certification of waiver from paying the maintenance fee otherwise required by 30 U.S.C. 286. (2) Disclosure may be made to appropriate Federal agencies when location is made within the agency's geographic area of responsibility. (3) Information from the record and/or the record will be transferred to the appropriate Federal, State, or local agency, or a member of the public in response to a specific request for pertinent information. (4) Information may also be provided to the Department of Justice or in a proceeding before a court or adjudicative body; or to Federal, State, local or foreign agencies when needed for enforcement of civil or criminal codes or applicable regulations concerning title rights upon the public land.

EFFECT OF NOT PROVIDING INFORMATION: Disclosure of this information is required by 30 U.S.C. 28f and 43 CFR Part 3830 for those qualified claimants wishing to take the small miner waiver allowed. Failure to supply the information required in this form to support the claimants certification of waiver from payment of the otherwise required maintenance fees will result in the waiver being disallowed and the mining claims subject to forfeiture by BLM under 30 U.S.C. 28i.

The Paperwork Reduction Act of 1995 requires us to inform you that:

This information is being collected to allow the BLM to determine if you qualify for a waiver from the payment of \$100 per mining claim or site maintenance fee established in 30 U.S.C. 28f and the implementing regulations at 43 CFR 3830. A response to this request is required in accordance with the statute to obtain your benefit.

BLM would like you to know that you do not have to respond to this, or any other, Federal agency-sponsored information collection unless it displays a currently valid OMB control number.

Public reporting burden for this form is estimated to average 8 minutes (0.133 hours) per response, including time to review instructions, gathering and maintaining data, and completing and reviewing the form. Direct comments regarding this burden estimate, or any other aspect of this form, to the U.S. Department of the Interior, Bureau of Land Management, (1004-0114) Bureau Clearance Officer (WO-630), Mail Stop 401 LS, 1849 C St., N.W., Washington, D.C. 20240.

FOR OFFICIAL USE ONLY

NOTICE!!

These documents have been scanned!

Do not place un-scanned documents beneath this notice!

Do not remove this notice from this file!

GPO Jacket No. 560-102
Print Order 61540
Rise Business Services, LLC
Job=AZ15 6/6/2019



Box Number= AZ15122



Claim Begin-End: AMC357879-AMC357880

5 Miscellaneous



NO DOCUMENTS FOUND

NO DOCUMENTS FOUND NO DOCUMENTS FOUND

NOTICE!!

These documents have been scanned!

Do not place un-scanned documents beneath this notice!

Do not remove this notice from this file!

GPO Jacket No. 560-102
Print Order 61540
Rise Business Services, LLC
Job=AZ15 6/6/2019



Box Number= AZ15122



Claim Begin-End: AMC357879-AMC357880

6 Location Notices-Amendments and Supporting Documents

928-5925988 Greg

> AMC 357879 AMC 357880

DEPARTMENT OF THE INTER BUREAU OF LAND MANAGEMENT **MINING CLAIMS**

Run Date/Time:

09/20/13 11:02 AM

(MASS) Serial Register Page

01 05-10-1872;017STAT0091;30USC26,28,34

Case Type 384101: LODE CLAIM

Claim Name: JOHN WAYNE Case Disposition: ACTIVE

Required Maintenance Fee:

\$140.00

Total Acres

20.660

Serial Number

Page 1 (

AMC357880

Lead File Number

AMC357879

Int Rel

LACEY GREG

PO BOX 446 EHRENBERG, AZ 85334-0446

CLAIMANT

County / State

Name & Address

District

LA PAZ County, AZ

COLORADO RIVER DO

Mer Twp Rng Sec

Subdivision

14 0040N 0210W 025

SW

Act Date	Code	Action Text	Action Remarks	Receipt Number
05/02/2003	403	LOCATION DATE		
05/07/2003	395	RECORDATION NOTICE RECD	\$25.00;1	676087
08/30/2013	682	MAINTENANCE FEE/\$140	2014;\$140	2875729
03/25/2013	480	EVID OF ASSMT FILED	2013	2762913
04/10/2012	483	SMALL MINER CERT FILED	2013	
04/10/2012	480	EVID OF ASSMT FILED	2012	2548132
04/04/2011	483	SMALL MINER CERT FILED	2012	
04/04/2011	480	EVID OF ASSMT FILED	2011	2320279
05/19/2010	483	SMALL MINER CERT FILED	2011	
05/19/2010	480	EVID OF ASSMT FILED	2010	2137650
05/22/2009	483	SMALL MINER CERT FILED	2010	
05/22/2009	480	EVID OF ASSMT FILED	2009	1926566
02/19/2008	483	SMALL MINER CERT FILED	2009	
02/19/2008	480	EVID OF ASSMT FILED	2008	1655962
08/08/2007	483	SMALL MINER CERT FILED	2008	
08/08/2007	480	EVID OF ASSMT FILED	2007	1539420
03/16/2006	483	SMALL MINER CERT FILED	2007	
03/16/2006	480	EVID OF ASSMT FILED	2006	1249389
07/21/2005	483	SMALL MINER CERT FILED	2006	
07/21/2005	480	EVID OF ASSMT FILED	2005	1114335
07/01/2004	483	SMALL MINER CERT FILED	2005	
07/01/2004	480	EVID OF ASSMT FILED	2004	904296
06/09/2003	483	SMALL MINER CERT FILED	2004	
06/09/2003	480	EVID OF ASSMT FILED	2003	693746
05/07/2003	484	LOCATION YEAR / MAINTENAN	2003	676087
03/25/2013	486	UNACCEPTABLE WAIVER	2014	
06/13/2003	669	LAND STATUS CHECKED		
05/07/2003	501	ACCT ADV IN LEAD FILE	AMC357879-357880;	
Line Nr	Remarl	KS		

DEPARTMENT OF THE INTER BUREAU OF LAND MANAGEMENT **MINING CLAIMS** (MASS) Serial Register Page

Run Date/Time:

09/20/13 11:14 AM

01 05-10-1872;017STAT0091;30USC26,28,34

Case Type 384101: LODE CLAIM

Total Acres

Serial Number

20.660

AMC357879

Lead File Number

AMC357879

Case Disposition: ACTIVE Required Maintenance Fee:

Claim Name: RAINMAKER

\$140.00

Int Rel

LACEY GREG

Name & Address

PO BOX 446 EHRENBERG, AZ 85334-0446

CLAIMANT

County / State

District

LA PAZ County, AZ

COLORADO RIVER DO

Mer Twp Rng Sec

Subdivision

14 0040N 0210W 025

Act Date	Code	Action Text	Action Remarks	Receipt Number
05/02/2003	403	LOCATION DATE		
05/07/2003	395	RECORDATION NOTICE RECD	\$25.00;1	676087
08/30/2013	682	MAINTENANCE FEE/\$140	2014;\$140	2875729
03/25/2013	480	EVID OF ASSMT FILED	2013	2762913
04/10/2012	483	SMALL MINER CERT FILED	2013	•
04/10/2012	480	EVID OF ASSMT FILED	2012	2548132
04/04/2011	483	SMALL MINER CERT FILED	2012	
04/04/2011	480	EVID OF ASSMT FILED	2011	2320279
05/19/2010	483	SMALL MINER CERT FILED	2011	
05/19/2010	480	EVID OF ASSMT FILED	2010	2137650
05/22/2009	483	SMALL MINER CERT FILED	2010	
05/22/2009	480	EVID OF ASSMT FILED	2009	1926566
02/19/2008	483	SMALL MINER CERT FILED	2009	
02/19/2008	480	EVID OF ASSMT FILED	2008	1655962
08/08/2007	483	SMALL MINER CERT FILED	2008	
08/08/2007	480	EVID OF ASSMT FILED	2007	1539420
03/16/2006	483	SMALL MINER CERT FILED	2007	
03/16/2006	480	EVID OF ASSMT FILED	2006	1252798
07/21/2005	483	SMALL MINER CERT FILED	2006	
07/21/2005	480	EVID OF ASSMT FILED	2005	1114335
07/01/2004	483	SMALL MINER CERT FILED	2005	
07/01/2004	480	EVID OF ASSMT FILED	2004	904296
06/09/2003	483	SMALL MINER CERT FILED	2004	
06/09/2003	480	EVID OF ASSMT FILED	2003	693746
05/07/2003	484	LOCATION YEAR / MAINTENAN	2003	676087
03/25/2013	486	UNACCEPTABLE WAIVER	2014	
06/13/2003	669	LAND STATUS CHECKED		
05/07/2003	501	ACCT ADV IN LEAD FILE	AMC357879-357880;	
Line Nr	Remari	ks		

Page 1 (

PARTMENT OF THE INTERIOR EAU OF LAND MANAGEMENT **MINING CLAIMS**

(LIVE) Serial Register Page

RunDate/Time: 06/11/03 02:28 PM

Page 1 of 1

01 05-10-1872;017STAT0091;30USC26,28,34

Case Type 384101: LODE CLAIM

Claim Name: RAINMAKER

Commodity: Case Disposition: ACTIVE

Serial Number AMC357879

LACEY GREG	1	BOX 1533	QUARTZSITE,	AZ 85346	CLAIMANT	0.000000
Mer Twp Rng	Sec	Quadrant Distric	ct/Resource	County		
14 0040N 021	0W 025	SW YUMA F	IELD OFFICE	LA PAZ		
Act Date	Code	Action	Action Remarks		Receipt Numl	oer
05/02/2003	403	LOCATION DATE				
05/07/2003	395	RECORDATION NOTICE RECD	\$25.00;1		676087	
05/07/2003	484	LOCATION YEAR / MAINTENANCE FEE	2003		676087	
06/09/2003	392	MONIES RECEIVED	\$10.00;1		693746	

DEPARTMENT OF THE INTERIOR REAU OF LAND MANAGEMENT **MINING CLAIMS**

(LIVE) Serial Register Page

RunDate/Time: 06/11/03 02:27 PM

Page 1 of 1

01 05-10-1872;017STAT0091;30USC26,28,34 Case Type 384101: LODE CLAIM

Claim Name: JOHN WAYNE

Commodity: Case Disposition: ACTIVE

Serial Number AMC357880

			QUARTZSITE	, AZ 85346	CLAIMANT	0.000000
Sec	Quadrant	District/	Resource	County		
W 025	SW	YUMA FIEL	D OFFICE	LA PAZ		
Code	Action		Action Remarks		Receipt Numb	per
403	LOCATION DATE					
395	RECORDATION NOTICE RECD		\$25.00;1		676087	
484	LOCATION YEAR / MAINTENA	NCE FEE	2003		676087	
	Code 403 395	Code Action 403 LOCATION DATE 395 RECORDATION NOTICE RECD 484 LOCATION YEAR / MAINTENA	Code Action 403 LOCATION DATE 395 RECORDATION NOTICE RECD 484 LOCATION YEAR / MAINTENANCE FEE	Code Action Action Remarks 403 LOCATION DATE 395 RECORDATION NOTICE RECD \$25.00;1 484 LOCATION YEAR / MAINTENANCE FEE 2003	Code Action Action Remarks 403 LOCATION DATE 395 RECORDATION NOTICE RECD \$25.00;1 484 LOCATION YEAR / MAINTENANCE FEE 2003	Code Action Action Remarks Receipt Numb 403 LOCATION DATE 395 RECORDATION NOTICE RECD \$25.00;1 676087 484 LOCATION YEAR / MAINTENANCE FEE 2003 676087

MINING CLAIM STATUS REPORT

Itatus Checked By: ______
ATP Checked By: _____
GEO Checked By: _____
Preadjudication By: _____
Final Adjudication By: _____

1001734

LEAD SERIAL NO. AMC 357879 THROUGH AMC 357880
LODE PLACER WILL SITE TUNNEL SITE ASSOCIATION PLACER DOCUMENT OF STATE OF
OVER-THE-COUNTER: MAIL: Timely Filed: YES NO
LEGAL DESCRIPTION: T
GENERAL JURISDICTION: BLM or NATIONAL FOREST I
SPLIT ESTATE LAND SX D PX D SRHE D OTHER DSpecify
WILDERNESS AREA (WA):
CLAIMS SUBJECT TO PL 359: YES D NO D
PROPER NOTICE FILED IF LOCATING ON SRHE: YES NO NO
COMMENTS:
¥
STATUS: PARTIALLY VOID
·

Return to:

Greg Lacey
bex 1533
Quartusite, AZ 85346

NOTICE OF MINING CLAIM LOCATION

1.	x⊠ Location	☐ Amendment		Relocation		
2.	☐ Placer	Lode		Millsite	□ 1	unnelsite
3.	Locator's name and a	ddress:				
	Greg Lacey					
			Name		-	
	Pe bex 1533		Address			
	Quartssite,		Arizon		8534	6
	Q 44. 1 64.5100,	City		State		Zip
4.	Name of claim:R	AINMAKER				· · · · · · · · · · · · · · · · · · ·
5.	Mav	2, 2003				
6.	The claim is 1500		600	_ feet wide.	The distance	from the Location
	monument to each end					
	_300 feet in a					
7.	The general course of	the claim is fro	m the <u>S</u> ●	uth	to the _	Northeat
	The location of the clair					
	G&SRB&M, La Pa					_
9.	If amending or relocat					
						_, Book,
	Mir					
0	Claim's location with r					ment is
٥.	the SE corner	f the claim	n is a	x 650(?)	feet in	a S76°E
	direction, to	gov't bra	ss cap	survey n	arker sk	owing
	the 1/4 Section The claim "as	l el Sectle aderlaps" a	ns 27/3 placer	claim F	amed "Wh	irlly Girl"
	and no surfac					
	the RAINMAKE	lede clai	m, which	h is bac	sed on di	SCOVE Y OF
	numerous minerals	eralized em	tereps	3001 X	1500' (se	ee map)
	ARIS "RIGETIA	TO TIME				
	The claim i	s lecated i	n a tr	ibutary t	te Farra	Gulck.
)at-	e <u>May 2, 200</u>	3			ť	
Jai	<u> </u>				Signature,	

MAP OF MINING CLAIM LOCATION

. Name of 0	Claim: KAINMAKER ((a lode claim)		
. The SI	corner of the	claim is <u>650?</u> feet	in a <u>\$76°E</u>	direction
	y monument or permane sap" survey marker		\	
Type of lo	cation monument: Pes	3t		
Type of co	orner and end monument	s: pests		B-18-11-1-1
The bearin	g and distance between	the corners of the clair	m are beginning at tl	ne
SW	corner of the claim, 15	500 feet in a NE	direc	ction to the
NW	corner, then _6	000 feet in a <u>\$7</u>	76° direc	ction to the
NE_	corner, then1	<u>-500</u> feet in a	SW dire	ction to the
SE	corner, then60	O feet in a NW	direction	to the point
of beginni	ng.	A CONTRACTOR		
		RAINMAKER		
· v		MAP		
	e thousand feet .●n Menument	Sestion 25	North Ai	rrow (1)
	lly Girl" claim	ONE MILE		
			,	ranteen
			PI	e e
7.4			PHOEN	, 3
	. 🕫		気で	
	•		37	
<u> </u>			027	640
MILE	OM2 /	Section 25	37	
ONE	SW1/4	, RATHMAKER L.	ode Claim	ACRES
1:		300300	JEG CTAIR	
		NE STATE		
	2	√-/-/€"Whirl:	ly Girl" Place	r
	WAYNE TV	1-1		
	Lone			
·	SW	-7	la de la companya de La companya de la co	
26 25 35 36	5 / #5°°73	() () () () () () () () () ()	2	5
ر المرافعات المرافعات	of a starting	dals/1/4 section	∍n. e ap 30	D
ection 25 La Par	Range21W Tov	vnship 4N	, G&SRB&M.	
Max	7 2, 2003		;	
ate	,			
			Signature	

Return to:

Greg Lacey
bex 1533
Quartssite, AZ

	NOTIC	E OF MIN	NG C	LAIM LOC	CATION
1.	XXX Location	Amendment		Relocation	
2.	Placer	**X Lode	·	☐ Millsite	☐ Tunnelsite
	The name and addr	ess of the Locator is			
	Greg Lacey				
			Name		
	po box 1533	-	1 1	. 3	
	Quartzsite		Address Arizona	1	853 4 6
		City	AL LEGIT	State	Zip
í.	The name of the cla	aim is <u>JOHN WAY</u>	NE		
5.					
).					om the Location monument
	to each end of the cl	aim is 300 feet	in a 570	direc	tion and <u>1500</u> feet in
	a N14°E	direction.			
' .	The general course of	of the claim is from the	ne Seu	th to the	ne NE
3.	The location of the cl		./4 •f , Tow	nship <u> </u>	. Range 21West
					County, Arizona.
١.		rating, the previous cla			
		•			, Book,
		Mining Distric			,
).					survey marker
	(brass cap) s	showing the 1/4	section	ns of Section	$15 \frac{25}{36} (E-W) an$
		R lode claim			
	The claim i	s just west of			
					
				.	
)at	ec <u>May 2, 20</u>	003			€ - ²⁵
			*	Sign	ature

MAP OF MINING CLAIM LOCATION

The type of corner and end monuments are 1. The bearing and distance between the corners of the claim are beginning at the SW corner of the claim, 600 feet in a S76°E direction to the SE corner, then 1500 feet in a NW direction to the NE corner, then 600 feet in a NW direction to the NW corner, then 1500 feet in a SW direction to the point of beginning. John Wayne MAP Section 25	3. The	type of location monument is _	r shewing the 1/4 of S Pest	
The bearing and distance between the corners of the claim are beginning at the SW corner of the claim, 600 feet in a S76°E direction to the SE corner, then 1500 feet in a NW direction to the NE corner, then 600 feet in a NW direction to the point of beginning. 1500 feet in a SW direction to the point of beginning.	The	type of corner and end monum	ents are	
corner, then 1500 feet in a NW direction to the NE corner, then 600 feet in a NW direction to the NW corner, then 1500 feet in a SW direction to the point of beginning. John Wayne MAP Section 25 One inch = One thousand feet LM= Location Monument ONE MILE Section 25 Sw 1/4 600' 1500' WMANE 10de (Rainmaker-lode elain)				
then 600 feet in a NW direction to the NW corner, then 1500 feet in a SW direction to the point of beginning. John Wayne MAP Section 25 North Arrow ONE MILE Section 25 Sw 1/4 600' 1500' WAYNE 10de (Rainmaker-lode claim) LW 26 25 (Ferrer #5 25	corne	er of the claim, 600 feet in	n a <u>S76°E</u> direction	to the SE
John Wayne MAP Section 25 One inch = One thousand feet LM= Location Monument ONE MILE Section 25 North Arrow ONE MILE Section 25 North Arrow I hode (Rainmaker-lede claim) LM LM LM LM LM LM LM LM LM L	corne	er, then <u>1500</u> feet in a <u>N</u>	14°E direction to the	NE corner,
John Wayne MAP Section 25 Due inch = One thousand feet LM= Location Monument ONE MILE Section 25 Sw 1/4 600' 1500' WANNE 1 ode (Rainmaker-lode claim) LM LM LM LM LM LM LM LM LM L				
John Wayne MAP Section 25 Due inch = One thousand feet LM= Location Monument ONE MILE Section 25 Sw 1/4 600' 1500' WANNE 1 ode (Rainmaker-lode claim) LM LM LM LM LM LM LM LM LM L	1	500 feet in a SW	direction to the point of be	ginning.
Section 25 North Arrow ONE MILE Section 25 North Arrow ONE MILE Section 25 North Arrow ONE MILE Reginmaker-lode claim) LM LM LM LM LM LM LM LM LM L			Jehn Wayne	
ONE MILE Section 25. Sw 1/4 600' 1500' NAME (Rainmaker-lode claim) LM (Perrants 25. 26. 26. 27. 1500' (Rainmaker-lode claim)				
Section 25 Sw 1/4 600 1500 Rainmaker-lode elaim) LM (Ferra#5 Fireer) 25	One inch LM= L	= One thousand feet •cation Monument		North Arrow
Section 25 SW 1/4 600' JOHN WAYNE (Rainmaker-lode claim) LM (Ferra #5 Placer) 25			ONE MILE	
Section 25 SW 1/4 600' JOHN Rainmaker-lode claim) LM (Ferra #5 Lager) 25				
Section 25 SW 1/4 600' JOHN (Rainmaker-lode elaim) LM (Ferra #5 Lager) 25				
Section 25 SW 1/4 600' JOHN (Rainmaker-lode elaim) LM (Ferra #5 Lager) 25				
Section 25 SW 1/4 600' JOHN Rainmaker-lode elaim) LM (Ferra #5 Lager) 25				
Section 25 SW 1/4 600' JOHN Rainmaker-lode claim) LM (Ferra #5 Lager) 25				
Section 25 SW 1/4 600' JOHN Rainmaker-lode elaim) LM (Ferra #5 Lager) 25				- G 5
1500' JOHNE WAYNE (Rainmaker-lode claim) LM (Ferra #5 Placer)				HOELS TA
1500' JOHNE WAYNE (Rainmaker-lode claim) LM (Ferra #5 Placer)	ILE			-640
1500' JOHNE WAYNE (Rainmaker-lode claim) LM (Ferra #5 Placer)	VE N		Section 25	A A
1500' JOHN WAYNE (Rainmaker-lede claim) LM (Ferra #5 Jacer)	ő	SW 1/4 600	•	RESOLUTION AND THE RESOLUTION AN
LM (Rainmaker-lede elaim) LM (Ferra #5) 26 25 (Ferra #5)			-9 576° E	
26 25 (Ferra #5		1500' / JOHNE		
26 25 (Ferra #5		NAINE Lode	, ,	
26 25 (Ferra #5 25	!	/ /(1	Rainmaker-lode claim)	
26 25 (Ferra #5 25		/ LM /		
/ Placer)		LI	1 /	٠.
35 36 / brass cap 1/4 sec. 36	I	r 📥	ra.#5	25
	26	25 / (Ferm	<u>#C1 </u>	

DEPARTMENT OF INTERIOR BUREAU OF LAND MANAGEMENT

RUN DATE:

06/11/20 Page 1 of

Input Parameters for Geographic Report with Land

System Id = CR

Admin State = AZ

Geo State =

Casetype begins with

Case Disp Txt = AUTHORIZED, CANCELLED, EXPIRED, No Match, PENDING, REJECTED, RELINQUISHED, VOID, WITHDRAWN

Mer Twp Rng =

Mtrs = 14 0040N 0210W 025

Commodity =

Pending Org =

Section =

Total Rows Returned:

3

RUN TIME: 02:31 PM

Adm State: AZ

UNITED STATES DEPARTMENT OF INTERIOR **BUREAU OF LAND MANAGEMENT GEOGRAPHIC REPORT WITH LAND** Sorted by Serial Number

RUN DATE:

06/11/2003

Page 1 of 1

Serial Number:

AZA 023039

Total Case Acres:

1.000

<u>Casetype</u>	Case Disp	14	0040N	0210W	<u>Sect</u>	Sur Typ	Sur Num	Suff	<u>Subdivision</u>	Act Pe
-----------------	-----------	----	-------	-------	-------------	---------	---------	------	--------------------	--------

380913 **AUTHORIZED**

FF 025

PORTION

Pend Υ

Serial Number:

AZA 029524

Total Case Acres:

5.000

Sur Typ Sur Num Suff Subdivision Casetype Case Disp 14 0040N 0210W Sect

> FF **NENWSWSE** 025

Act Pend

Serial Number:

380913

AZA 031145

AUTHORIZED

Total Case Acres:

1.000

Sur Typ Sur Num Suff Casetype Case Disp <u>Sect</u> Subdivision 14 0040N 0210W **Act Pend**

ALIQ SWSW; 025 380913 **AUTHORIZED**

Υ

TOWNSHIP 4 NORTH RANGE 21 WEST OF THE GILA AND SALT RIVER MERIDIAN, ARIZONA

STATUS OF PUBLIC DOMAIN LAND AND MINERALTITLES

4 36.14 3 40.00 2 40.00 1 40 5	00 4 40 00 1; 40.00 12 40.00 1; 40.00	4 39.96 3 39.88 2 39.80 1 39.72	4 39.75 3 39.89 2 40.03 1 40.17	4 40.21 3 40.15 2 40.09 1 40.03	4 40.00 3 40.00 Z 40.00 1 40.00	
5 36.17	1 /	4 4 4 4 .	·	<u> </u>		INDEX TO SEGREGATES
İ	1					RESURVEY ORIGINAL BUT TRACT NO T R SEC S
6 36.21 6	5	4	3	2	ł	
7 36.2a						
1 30.22	1					
1 36.26	1					
2 32.27	/					
3 36.27 7	8.	9	10	11	12	FOR ORDERS EFFECTING DISPOSAL I UNIDENTIFIED LANDS WITHDRAWN FO
	7			1		MINERALS, WATER AND/OR OTHER F REFER TO INDEX OF MISCELLANEOU
4 36.28	1					DIST. MO. 5
1 36 31	+ + -					PHX 079308 0 1/3/1940 Opens L Location, Entry & Pol Subject to
						3ec 19,80,81,88,89,30,31,32,
2 34.37	\$/					
3 34 43 18	17	16	15	14	13	
4 34 49 E E E E E E E E E E E E E E E E E E	! */					
* S	/	10 11/22/1873 Wal Colo 91/4	Ind Res			
1 36.55 Grazing Diet. pp. 2						
7 34.60	A 23400 Win Wot Salas					
Min Mat 5	20	21	22	23	24	
3 36.66	20			23	27	
4 36.27						
1 36.76	<u> </u>	ļ	· · · · · · · · · · · · · · · · · · ·			
2 36.80						
3 36.84 30	29	28	27	. 26	25	
					:	
4 36 66						
1 38.92						
2 38.90						
1 -,	70	,,,	7.4	SEE SUPPLEMENTAL PLAT	SEE SUPPLEMENTAL PLAT	
3í 3 37.02	32	33	34	35	36	CUMMENT TO BY
4 37.08	A 8829 RAV 5'					COMMENT TO ST
	all The The Table	-		I	Į	Lat. 33° 38'11" N

LR2000 Pro	<u>oduction</u>	U.S	. DEPARTMENT OF T	HE INT	ERIOR							
Case Reco	rdation	BI	JREAU OF LAN	D MA	NAGEM	IENT						
View Mining C View/Update Mass Owne	е		Click To Map It			Mir	ning Cla	ims				
Mass Action Mass Rema	n arks											
View Statu	IS			Las	t modifie	d: 09/	06/2013 05:02:19	Statu	s: ACTIVE			
LLD / La	and		Serial Number									
View LLD			AMC357879	ν	iew \	oid .	Delete Co	эру				
Customer	Name		Serial Regi	ster Pag	e							
New View/Update	e		Series Series									
Transactio												
Mass Upd F	Report	Cas	e Header Details	6								
MC CBS Ex		Cas	e Type Claim N	lame	Comm	odity	Lead File Nr	Case Acre	es Curr Mnt F	ee		
MC PayPort		384	101 RAINMAKE	R			AMC357879	20.660	\$140.00			
Data Scan		U	pdate Header Details									
Case Scan Administr	ration											
My Permiss		0	ner Details									
Decode Tab	oles		ch Criteria:	Se	arch Colur	nn:	Search					
™ III Rep	2000 orts		Proprietor Na	-		Int Re		s	Address2		City	
		LAC	CEY GREG			58	PO BOX 446			EHREN	IBERG	
IIII IIII Rep	R	Up	date Customer Details	# Cus	tomers: 1	Updat	e Multiple Cases					
Switch Scr	reen		d Description Description	etails	D		+: S	ah Calumni	•	Search		
		Meric	idian: Township:	اموعا	Range:			ch Column:	SMA	Search		
		14	0040N 0210V	$\overline{}$	X	VSEG			OO RIVER RESRV			
Function	n Kove		WINDS AND DESCRIPTION OF THE PROPERTY OF THE P			ndata M	ultiple Cases	// O O C C / W	301,172,1112,111			
	Back			" Loca	itions.	Parity in	unipio odisos					
Alt <-	Forwar	_										
Alt-F2	Switch	-Acti	on Details									
Alt-F4	Close	-	ch Criteria:		arch Colur		Sea	CALL DE LA COLONIA DE LA COLON				
Backspace			Date (mm/dd/yyyy				tion Taken	Ac	tion Remarks	Receipt Nr		
	1=5.5.1	\vdash	05/02/2003		LOCATIO							
			05/07/2003	_			N NOTICE RECD		5.00;1	676087		
			04/10/2012				CERT FILED	201			DAID	MIFEOS
			08/30/2013	_	MONIES				80.00;1	2875729	1-1112	
			03/25/2013				BLE WAIVER	201				
		6	03/25/2013	480	EVID OF	ASSN	IT FILED	201	3	2762913		
		7	04/10/2012	480	EVID OF	ASSN	IT FILED	201	2	2548132		
			Ipdate Action Details	# Acti	ons: 28	Jpdate N	Multiple Cases					
		Pon	narks									
			ch Criteria:	Se	arch Colur	nn:	Search	500				
		Line				mark	THE RESERVE OF THE PARTY OF THE					
			No Data Foun	d								
		R MARIE	Update Remarks	# Rem	arks: 0		■ Update Mult	tiple Cases				
		Тор	of Screen									

United States Department of the Interior BUREAU OF LAND MANAGEMENT ARIZONA STATE OFFICE 222 North Central Avenue

Phoenix, Arizona 85004-2203

3800 (957) MH

The enclosed serial register pages identifies the serial numbers that have been assigned to your mining claim location notices. If any information is not correct, please notify Mary Hyde at (602) 417-9356.

ADDITIONAL INFORMATION

ASSESSMENT YEAR: Begins at 12 noon September 1 through 12 noon the following September 1.

If the claim is located on or before September 1 and near the end of the assessment year, you must pay the \$135 plus an additional \$100 maintenance fee to cover the upcoming assessment year. If you qualify for a waiver, you may submit a Small Miner's Waiver Certification (waiver) rather than pay the \$100 for the assessment year. (Example: If the location date is August 28 and you file with BLM September 5, you must pay \$135 for the assessment year in which the claim is located and either pay an additional \$100 maintenance fee or file a waiver for the following year at the same time. If you do not qualify for a waiver, you must pay the additional \$100 maintenance fee.)

MAINTAINING CLAIMS: Either a \$100 Maintenance Fee or a Certification must be filed on or before each September 1 and is filed in advance for the upcoming year. There is no fee required for the waiver. If you file a waiver, you must file a Proof of Labor or Notice of Intention to Hold by December 30th. BLM service charge is \$5 per claim.

<u>CHANGE OF ADDRESS:</u> It is important to notify us of any change of address. Please list the claim name and serial number. There is no fee for a change of address.

<u>AMENDMENTS:</u> If a correction is required on the original location notice, an amended notice should be filed with the BLM and County Recorder. BLM service charge is \$5 per claim. You cannot amend a mining claim to add additional acreage or locators, or to change the type of claim (i.e., lode to placer).

TRANSFER OF INTEREST: If there is a change of ownership, the notarized transfer document must be filed with BLM and the County Recorder. BLM service charge is \$5 per claim.

PRIOR TO OPERATION: Contact the BLM Field Office or Forest Service Office having jurisdiction over the land in which your claim is located pertaining to what type of work you are allowed to do and what steps are required, such as casual work, notice or plan of operations, and bond requirements.

DEPARTMENT OF THE INTERION UREAU OF LAND MANAGEME... MINING CLAIMS

(LIVE) Serial Register Page

RunDate/Time: 06/13/03 03:19 PM

01 05-10-1872;017STAT0091;30USC26,28,34 Case Type 384101: LODE CLAIM

Claim Name: RAINMAKER

Commodity:
Case Disposition: ACTIVE

Page 1 of 2

Serial Number AMC357879

Name & Address LACEY GREG		POT 1522			Int Rel	% Interest
DACE! GREG		BOX 1533	QUARTZSITE	E, AZ 85346	CLAIMANT	0.000000
Mer Twp Rng	Sec	Quadrant Distr	lct/Resource	County		*
14 0040N 021	0W 025	SW YUMA	FIELD OFFICE	LA PAZ		
Act Date	Code	Action	Action Remarks		Receipt Num	nber
05/02/2003	403	LOCATION DATE				
05/07/2003	395	RECORDATION NOTICE RECD	\$25.00;1		676087	
06/09/2003	483	SMALL MINER CERT FILED	2004			
06/09/2003	480	EVID OF ASSMT FILED	2003		693746	
05/07/2003	484	LOCATION YEAR / MAINTENANCE FEI	E 2003	•	676087	
06/13/2003	669	LAND STATUS CHECKED				
06/09/2003	392	MONIES RECEIVED	\$10.00;1		693746	

DEPARTMENT OF THE INTERIOR **⇒UREAU OF LAND MANAGEME MINING CLAIMS**

(LIVE) Serial Register Page

RunDate/Time: 06/13/03 03:19 PM

01 05-10-1872;017STAT0091;30USC26,28,34 Case Type 384101: LODE CLAIM

Claim Name: JOHN WAYNE

Commodity: Case Disposition: ACTIVE

Page 2 of 2

Serial Number AMC357880

LACEY GREG		BOX 1533	QUARTZSITE	, AZ 85346	CLAIMANT	0.000000	
Mer Twp Rng	Sec	Quadrant Di	strict/Resource	County			
14 0040N 0210W 025			MA FIELD OFFICE	LA PAZ			
Act Date	Code	Action	Action Remarks		Receipt Nu	nber	
05/02/2003	403	LOCATION DATE					
05/07/2003	395	RECORDATION NOTICE RECD	\$25.00;1		676087		
06/09/2003	483	SMALL MINER CERT FILED	2004				
06/09/2003	480	EVID OF ASSMT FILED	2003		693746		
05/07/2003	484	LOCATION YEAR / MAINTENANCE	FEE 2003		676087		
06/13/2003	669	LAND STATUS CHECKED					

GREG LACEY
P.O. BOX 1533
QUARTZSITE AZ 85346
PHONE 928-927-5285







2003 MAY - DEPT. OF INTERIOR B.L.M.

222 TENOFFICE PHOENIX, APIZONA PHOENIX ARIZ (85004 - 2203)

细胞口口外外温度口语

P.S. LA PAZ County RECORDER HAS ORIGINAL FORMS MAY 2, 2002